#### Alliance Regional Water Authority Board of Directors

#### **REGULAR MEETING**



#### **BOARD MEMBER PACKETS**

Wednesday, January 25, 2023 at 3:00 P.M.

Call-In Number: 1-346-248-7799 Meeting ID: 883 0489 7366 Passcode: 502711

#### **BOARD MEMBER PACKETS**

Wednesday, January 25, 2023 at 3:00 PM County Line SUD Offices, 8870 Camino Real, Kyle, TX 78640

This Notice is posted pursuant to the Texas Open Meetings Act (Texas Government Code Chapter 551). The Alliance Regional Water Authority (the Authority) Board of Directors will hold a meeting at 3:00 PM, Wednesday, January 25, 2023, at the County Line Special Utility District Offices, 8870 Camino Real, Kyle, Texas. The presiding officer of the meeting will be physically present at the location noted above. Some directors may participate remotely through videoconference. The public may observe this meeting in person or by using the following videoconference link and/or calling the number and code provided:

#### **ZOOM MEETING LINK**

Call-In Number: 1-346-248-7799 Meeting ID: 875 1870 3845 Passcode: 916485

Members of the public wishing to make public comment during the meeting must (1) be present at the public meeting location or (2) join by videoconference and register by emailing <a href="mailto:info@alliancewater.org">info@alliancewater.org</a> prior to 3:00 p.m. on January 25, 2023. Public comment is not allowed by call-in. This meeting will be recorded and the audio recording will be available on the Authority's website after the meeting. A copy of the agenda packet will be available on the Authority's website at the time of the meeting. Additional information can be obtained by calling Graham Moore at (512) 294-3214.

- A. CALL TO ORDER
- B. ROLL CALL
- C. PUBLIC COMMENT PERIOD (Note: Each person wishing to speak must register with the Executive Director at <a href="mailto:info@alliancewater.org">info@alliancewater.org</a> before 3:00 p.m.)
- D. CONSENT AGENDA

The items included in the Consent Agenda portion of this meeting agenda can be considered and approved by the Board of Directors by one motion and vote. A Board member may request that an item included in the Consent Agenda be considered separately, in which event the Board of Directors will take action on the remaining Consent Agenda items and then consider the item removed from the Consent Agenda.

- D.1 Consider approval of minutes of the Regular Meeting held December 21, 2022. ~ *Graham Moore, P.E., Executive Director*
- D.2 Consider approval of financial reports for periods ending October 2022 and November 2022. ~ *Graham Moore, P.E., Executive Director*

#### **BOARD MEMBER PACKETS**

Wednesday, January 25, 2023 at 3:00 PM County Line SUD Offices, 8870 Camino Real, Kyle, TX 78640

- D.3 Consider approval of the Quarterly Investment Report for the period ending on December 31, 20202. ~ *Graham Moore, P.E., Executive Director*
- E. PUBLIC HEARINGS / PRESENTATIONS
- F. ITEMS FOR DISCUSSION NOT REQUIRING ACTION
  - F.1 Report on Technical Committee activities. ~ *Graham Moore, P.E., Executive Director*
  - F.2 Update on status of groundwater management in project target area, and Gonzales County Underground Water Conservation District, Plum Creek Conservation District, Groundwater Management Area 13, Region L Planning Group, Guadalupe-Blanco River Authority, Hays County and CAPCOG activities. ~ Graham Moore, P.E., Executive Director
- G. EXECUTIVE DIRECTOR AND LEGAL COUNSEL REPORTS Update on future meeting dates, locations, status of Authority procurements, Executive Director activities, other operational activities and the status of legal issues, where no action is required. ~ Graham Moore, P.E., Executive Director / Mike Gershon, Lloyd Gosselink Rochelle & Townsend, P.C.

#### H. ITEMS FOR ACTION OR DISCUSSION/DIRECTION

- H.1 Update and possible direction to Staff regarding construction of the Authority's Phase 1B program. ~ *Toby Flinn, P.E., Pape-Dawson Engineers*
- H.2 Update and discussion regarding the status of the Authority's Phase 1B program, and direction to staff and consultants. ~ *Ryan Sowa, P.E., Kimley-Horn & Associates*
- H.3 Update, discussion and possible direction to Staff regarding the status of negotiations of the Carrizo Water System Operations and Maintenance Agreement with the Guadalupe-Blanco River Authority. ~ *Graham Moore, P.E., Executive Director*
- H.4 Discussion and possible direction to Staff regarding the Authority's standing committees. ~ *Graham Moore, P.E., Executive Director*

#### **BOARD MEMBER PACKETS**

Wednesday, January 25, 2023 at 3:00 PM County Line SUD Offices, 8870 Camino Real, Kyle, TX 78640

- H.5 Update, discussion and possible direction to Staff regarding the request by the Gonzales County Underground Water Conservation District to borrow funds from the Eastern Mitigation Fund. ~ Graham Moore, P.E., Executive Director
- H.6 Discussion and possible adoption of the Authority's Board of Directors meeting schedule for 2023. ~ *Graham Moore, P.E., Executive Director*
- H.7 Discussion of legislative issues for the 88<sup>th</sup> Texas Legislature, and possible direction to Staff. ~ *Scott Miller / Jeff Hecker, The Schlueter Group.*
- I. BOARD MEMBER ITEMS OR FUTURE AGENDA ITEMS Possible acknowledgement by Board Members of future area events and/or requests for item(s) to be placed on a future agenda where no action is required.

#### J. EXECUTIVE SESSION

- J.1 Executive Session pursuant to the Government Code, Section 551.071 (Consultation with Attorney) and/or Section 551.072 (Real Property Deliberations) regarding:
  - A. Water supply partnership options
  - B. Groundwater leases
  - C. Acquisition of real property for water supply project purposes
- J.2 Action from Executive Session on the following matters:
  - A. Water supply partnership options
  - B. Groundwater leases
  - C. Acquisition of real property for water supply project purposes

#### K. ADJOURNMENT

NOTE: The Board of Directors may meet in Executive Session for any purpose authorized under the Texas Open Meetings Act, Chapter 551 of the Texas Government Code, for any item listed on this agenda or as otherwise authorized by law. An announcement will be made of the basis for Executive Session. The Board of Directors may also publicly discuss any item listed on the agenda for Executive Session.

#### **BOARD MEMBER PACKETS**

Wednesday, January 25, 2023 at 3:00 PM County Line SUD Offices, 8870 Camino Real, Kyle, TX 78640

#### A. CALL TO ORDER

No Backup Information for this Item.

#### **BOARD MEMBER PACKETS**

Wednesday, January 25, 2023 at 3:00 PM County Line SUD Offices, 8870 Camino Real, Kyle, TX 78640

#### B. ROLL CALL

NAME	TERM ENDS	PRESENT
Mayor Jane Hughson (San Marcos)	April 2023	
Regina Franke (CRWA - General Manager, Crystal Clear SUD)	April 2023	
Tim Samford (Kyle – Treatment Operations Manager)	April 2024	
Blake Neffendorf – Treasurer (Buda – Assistant Director of Public Works)	April 2023	
Councilmember Mark Gleason (San Marcos)	April 2025	
Humberto Ramos – Vice Chair (CRWA – Water Resources Director)	April 2024	
Amber Lewis (Kyle – Assistant City Manager)	April 2024	
Tyler Hjorth (San Marcos – Director, Utilities)	April 2024	
Chris Betz – Chair (CRWA – Project Coordinator, County Line SUD)	April 2025	
Derrick Turley (Kyle – Water Production Supervisor)	April 2024	
Shaun Condor (San Marcos –Director of Engineering & CIP)	April 2025	
Pat Allen (CRWA - General Manager, Green Valley SUD)	April 2023	
Paul Kite (San Marcos – Asst. Director of Public Services)	April 2025	

#### **BOARD MEMBER PACKETS**

Wednesday, January 25, 2023 at 3:00 PM County Line SUD Offices, 8870 Camino Real, Kyle, TX 78640

**C.** PUBLIC COMMENT PERIOD (Note: Each person wishing to speak must register with the Executive Director at <a href="mailto:info@alliancewater.org">info@alliancewater.org</a> before 3:00 p.m.)

#### **BOARD MEMBER PACKETS**

Wednesday, January 25, 2023 at 3:00 PM County Line SUD Offices, 8870 Camino Real, Kyle, TX 78640

#### D. CONSENT AGENDA

Items D.1 through D.3 are presented as part of the consent agenda.

#### **BOARD MEMBER PACKETS**

Wednesday, January 25, 2023 at 3:00 PM County Line SUD Offices, 8870 Camino Real, Kyle, TX 78640

**D.1** Consider approval of minutes of the Regular Meeting held December 21, 2022. ~ *Graham Moore, P.E., Executive Director* 

#### Attachment(s)

• 2022 12 21 Board Meeting Minutes

#### **Board Decision(s) Needed:**

• Approval of minutes.



#### **Alliance Regional Water Authority**

#### **BOARD MEETING**

#### **MINUTES**

#### Wednesday, December 21, 2022

The following represents the actions taken by the Board of Directors of the Alliance Regional Water Authority (ARWA) in the order they occurred during the meeting. The Board of Directors convened in a meeting on Wednesday, December 21st, 2022 at County Line Special Utility District Offices.

#### A. CALL TO ORDER.

 The Alliance Water Board Meeting was called to order at 3:02 p.m. by Mr. Betz.

#### B. ROLL CALL.

- Present: Hughson, Franke, Samford, Gleason, Ramos, Lewis, Betz, Turley, Condor, Allen and Kite with Neffendorf joining in Item H.1 and Hjorth joining in Item F.1 and leaving the meeting during the Executive Session.
- Absent: None.

#### C. PUBLIC COMMENT PERIOD

None.

#### D. CONSENT AGENDA

- D.1 Consider approval of minutes of the Regular Meeting held November 16, 2022.
  - Motion to approve the consent agenda as presented made by Mr. Samford, seconded by Mr. Ramos and approved on a 11-0 vote.

#### E. PUBLIC HEARINGS / PRESENTATIONS

None.

#### F. ITEMS FOR DISCUSSION NOT REQUIRING ACTION

- F.1 Report on Technical Committee activities.
- F.2 Update on status of groundwater management in project target area, and Gonzales County Underground Water Conservation District, Plum Creek Conservation District, Groundwater Management Area 13, Region L Planning Group, Guadalupe-Blanco River Authority, Hays County and CAPCOG activities.
  - No items opened.

#### G. EXECUTIVE DIRECTOR AND LEGAL COUNSEL REPORTS

- Mr. Moore reported on his Public Funds Investment Act training.
- No action.

#### H. ITEMS FOR ACTION OR DISCUSSION/DIRECTION

- H.1 Update and possible direction to Staff regarding construction of the Authority's Phase 1B program.
  - Ryan Moloney with Pape-Dawson provided the Phase 1B Construction Update.
  - No Action.
- H.2 Update and discussion regarding the status of the Authority's Phase 1B program, and direction to staff and consultants.
  - Mr. Sowa provided an update on the Phase 1B Program.
  - Mr. Ramos asked the size of the South Elevated Tank.
  - Mr. Sowa responded that it is a 1.0 million gallon tank.
  - Mr. Ramos asked if a logo will be added to it.
  - Mr. Moore and Mr. Sowa noted that the bids will include a logo as an alternative item – this will be brought to the Board for consideration as to whether or not to add it..
  - No Action.
- H.3 Consider adoption of Resolution 2022-12-21-001 awarding a construction contract to Garney Companies, Inc. for the Phase 1B Treated Pipeline Segment E Project, contingent upon approval of the award by the Texas Water Development Board.
  - Motion to adopt Resolution 2022-12-21-001 awarding a construction contract to Garney Companies, Inc. for the Segment E project was made by Mr. Ramos, seconded by Ms. Lewis and approved on a 13-0 vote.

- H.4 Consider adoption of Resolution 2022-12-21-002 approving Work Order #6 with Walker Partners, LLC for Construction Administration Services on the Authority's Phase 1B Segment E Project, as recommended by the Technical Committee.
  - Motion to adopt Resolution 2022-12-21-002 approving Work Order #6
    with Walker Partners for construction administration on Segment E
    was made by Ms. Lewis, seconded by Mr. Allen and approved on a 130 vote.
- H.5 Consider adoption of Resolution 2022-12-21-003 approving Work Order #7 with Pape-Dawson Engineers, Inc. for Construction Management and Inspection Services on the Authority's Phase 1B program, as recommended by the Technical Committee.
  - Motion to adopt Resolution 2022-12-21-003 approving Work Order #7 with Pape-Dawson was made by Mr. Samford, seconded by Mr. Turley and approved on a 13-0 vote.
- H.6 Consider adoption of Resolution 2022-12-21-004 approving a Pipeline Crossing Agreement between the Authority and the Union Pacific Railroad Company for the Segment C pipeline near Kohler's Crossing in Kyle.
  - Board directed Staff to seek an additional provision that if the Union Pacific Railroad adds anything in the future that requires the Authority's infrastructure to be relocated that the Authority be reimbursed for the land and construction costs to relocate.
  - No Action.
- H.7 Consider adoption of Resolution 2022-12-21-005 setting the Authority's priorities for the 88<sup>th</sup> Texas Legislative Session. ~ *Graham Moore, P.E., Executive Director.* 
  - Motion to adopt Resolution 2022-12-21-005 setting the Authority's priorities for the 88<sup>th</sup> Texas Legislative Session was made by Ms. Hughson, seconded by Mr. Samford and approved on a 13-0 vote.
- I. BOARD MEMBER ITEMS OR FUTURE AGENDA ITEMS
  - No discussion.
- J.1 The Board of Directors recessed into Executive Session at 4:07 p.m. pursuant of the Government Code, Section 551.071, to seek the General Counsel's advice regarding matters involving attorney-client privilege, Section 551.072 to discuss water supply project partnership options. The Board of Directors reconvened from Executive Session at 5:26 p.m.

- J.2 Action from Executive Session on the following matters:
  - A. Water supply partnership options
  - B. Groundwater leases
  - C. Acquisition of real property for water supply project purposes.
  - D. Rocco Moses, James Paul Moses and Richard Lawrence v. Alliance Regional Water Authority, Cause No. 22-O-383 filed in Caldwell County District Court and related disputes with Rocco Moses, James Paul Moses and Richard Lawrence, including possible settlement agreement and direction to Staff
  - Motion for Staff to proceed as directed in Executive Session was made by Mr. Ramos, seconded by Ms. Franke and approved on a 12-0 vote.

#### K. ADJOURNMENT

 Meeting was adjourned at 5:28 p.m. based on the motion by Mr. Ramos, seconded by Mr. Samford on a 12-0 vote.

APPROVED:	, 2023
	ATTEST:
Chair, Board of Directors	Secretary, Board of Directors

#### **BOARD MEMBER PACKETS**

Wednesday, January 25, 2023 at 3:00 PM County Line SUD Offices, 8870 Camino Real, Kyle, TX 78640

**D.2** Consider approval of financial reports for periods ending October 2022 and November 2022. ~ *Graham Moore, P.E., Executive Director* 

#### Attachment(s)

• Financial reports for periods ending October 2022 and November 2022.

#### **Board Decision(s) Needed:**

• Approval of the financial reports.



### **Alliance Regional Water Authority**

Financial Statements (Compilation)

For the One Month Ended and Year-to-Date October 31, 2022

# Alliance Regional Water Authority Balance Sheet

As of October 31, 2022

	Oct 31, 22
ASSETS	
Current Assets	
Checking/Savings	
1004 · Broadway Bank	
1005 Broadway Checking (8040)	-540,616.25
1010 · Broadway Savings (4415)	656,769.50
Total 1004 · Broadway Bank	116,153.25
1015 · TexStar	
1015-01 · TexStar (3310)	23,844,038.66
1015-02 · TexStar (0300)	37,243,780.39
Total 1015 · TexStar	61,087,819.05
4050 Busselves Bauls (Basses II)	
1050 · Broadway Bank (Reserved)	609 005 76
1051 · CRWA Debt Service (2785) 1052 · Kyle Debt Service (2787)	608,095.76 418,856.88
1052 · Kyle Bebt Service (2767) 1055 · San Marcos Debt Service (6390)	527,408.28
1056 - Buda Debt Service (6391)	92,674.94
1000 Bada Best Gervice (0001)	
Total 1050 · Broadway Bank (Reserved)	1,647,035.86
1100 · Escrow Accounts	
1105 · BOKF, Escrow, CRWA Series 2015A	336,900.66
1106 · BOKF, Escrow, Kyle Series 2015B	223,161.12
1111 · BOKF, Escrow, CRWA Series 2019A	1,790,230.85
1112 · BOKF, Escrow, Kyle Series 2019B	1,632,593.87
1113 · BOKF, Escrow, SM Series 2019C	2,078,398.24
1114 · BOKF, Escrow, Buda Series 2019D	294,134.78
1115 · BOKF, Escrow, CRWA Series 2020A	24,184,730.05
1116 · BOKF, Escrow, CRWA 2020A-LM67	8,391,872.44
1117 · BOKF, Escrow, Kyle Series 2020B	22,053,941.29
1118 · BOKF, Escrow, Kyle 2020B-LM68	7,647,644.24
1119 · BOKF, Escrow, SM Series 2020C 1120 · BOKF, Escrow, SM 2020C-LM69	28,109,105.34 9,739,307.66
1121 · BOKF, Escrow, BUDA Series 2020D	3,883,169.36
1122 · BOKF, Escrow, Buda 2020D-LM70	1,372,654.13
Total 1100 · Escrow Accounts	111,737,844.03
Total Checking/Savings	174,588,852.19
Total Current Assets	174,588,852.19
Fixed Assets	
1405 · Engineering & Construction Cost	2,402,294.20
1420 · Projects in Progress (Cash)	
1420-01 · Legal Support	64,673.27
1420-02 · Hydrogelogic Support	206,830.58
1420-03 · PCCD Permitting	105,095.16
1420-04 · Kyle Water Model	25,000.00 45,251.01
1420-11 · Legal Support, GBRA	45,231.01
Total 1420 · Projects in Progress (Cash)	446,850.02

### **Alliance Regional Water Authority** Balance Sheet As of October 31, 2022

	Oct 31, 22
1430 · Projects in Progress Eng (Cash)	
1430-02 · Engineering - Plumbing Plan	17,663.79
1430-03 · Engineering Fees-ROW	11,594.69
1430-05 · Engineering - Rate Study	50,760.00
1430-06 · DPR Study	59,880.00
1430-07 · Alignment Study	261,120.80
1430-08 · Prelim Engineering-Well Field	65,586.00
1430-09 · GCUWCD Monitoring Wells	129,175.39
1430-10 · 2017 SWIFT Funding Apps	23,107.96
1430-11 · Blanco Basin WW	84,189.00
1430-12 · Phase 1B Programming	107,761.14
1430-13 · ARWA-GBRA MOU Study	15,000.00
1430-14 · Phase 1A GIS	59,840.62
Total 1430 · Projects in Progress Eng (Cash)	885,679.39
1440 · Projects in Prog Eng. (Finance)	300,010.00
1440-01 · Engineering-Phase 1A Pipeline	540,838.84
1440-01 Engineering-Phase 1A Pump Stat	1,001,947.66
1440-03 · Engineering-ROW Acquisition	405.264.67
1440-04 · Phase 1A Const Observation	1,106,944.56
1440-05 · Phase 1A-Construction Trailer	71.690.51
1440-06 · Phase 1A Segment A Construction	1,734,150.32
1440-07 · Phase 1A BPS Construction	5,142,172.37
1440-08 · Phase 1A Segment B Construction	3,980,928.06
1440-15 · Land Acquisition Phase 1B	35,306,309.11
1440-16 · Phase 1B-Owners Rep	11,477,118.88
1440-17 · Phase 1B Environmental	3,636,275.53
1440-18 · Phase 1B Segment A Design	3,019,231.58
1440-19 · Phase 1B Segment B Design	2,844,021.71
1440-20 · Phase 1B Segment C Design	3,754,591.33
1440-21 · Phase 1B Segment D Design	2,734,106.94
1440-22 · Phase 1B Segment E Design	2,184,599.52
1440-23 · Phase 1B Land Attorney	3,092,981.82
1440-24 · Phase 1B Hydrogeology	540,941.00
1440-25 · Phase 1B WTP Design	5,420,004.70
1440-26 · Raw Water Infr.	1,610,337.25
1440-27 Phase 1B Program Survey	3,339,786.41
1440-28 · Phase 1B BPS Design	2.881.222.97
1440-29 · GVEC Construction-in-Aid	1,740,143.30
1440-30 · Phase 1B Inline Tanks	440,447.06
1440-31 · Construction Mgmt & Inspection	4,482,737.78
1440-32 · Phase 1B Construction ARWA Only	3,980,500.95
1440-33 · SCADA Programming	395,225.60
1440-34 · Materials Testing	359,425.93
1440-35 · Shared Construction	70,044,210.88
Total 1440 · Projects in Prog Eng. (Finance)	177,268,157.24
1447 · Land & Easements	938,215.70
1448 · Capitalized Interest 1448-51 · Cap Interest, CRWA Series 2015A	152,369.03
1448-52 · Cap Interest, Kyle Series 2015B 1448-53 · Cap Interest, CRWA Series 2017A	222,143.28 127,269.80
1448-53 · Cap Interest, CRWA Series 2017A 1448-54 · Cap Interest, Kyle Series 2017B	116,100.88
1448-55 · Cap Interest, SM Series 2017C	65,904.35
1448-56 · Cap Interest, SM Series 2017C	9,576.21
1770-00 Oap Interest, Duud Series 2017D	3,370.21
Total 1448 · Capitalized Interest	693,363.55
Total Fixed Assets	182,634,560.10

### **Alliance Regional Water Authority** Balance Sheet As of October 31, 2022

	Oct 31, 22
Other Assets 1900 · Deferred Outflow	42,509.25
Total Other Assets	42,509.25
TOTAL ASSETS	357,265,921.54
LIABILITIES & EQUITY Liabilities Current Liabilities Accounts Payable 2000 · Accounts Payable	5,407,452.70
Total Accounts Payable	5,407,452.70
Credit Cards	0,107,102.70
2006 · Chase Bank VISA Card	13,286.10
Total Credit Cards	13,286.10
Other Current Liabilities 2100 · Payroll Liabilities 2102 · 401(a) Liability 2103 · Net Pension Liability 2104 · Pension Deferred Inflows 2106 · Accrued Vacation 2300 · Accrued Costs 2350 · Accrued Interest Payable 2351 · Accrued Int Payable, CRWA 2015A 2352 · Accrued Int Payable, Kyle 2015B 2353 · Accrued Int Payable, CRWA 2017A 2354 · Accrued Int Payable, Kyle 2017B 2355 · Accrued Int Payable, SM 2017C 2356 · Accrued Int Payable, Buda 2017D 2357 · Accrued Int Payable, CRWA 2019A 2358 · Accrued Int Payable, Kyle 2019B 2359 · Accrued Int Payable, Kyle 2019B 2350 · Accrued Int Payable, Buda 2019D 2361 · Accrued Int Payable, CRWA 2020A 2362 · Accrued Int Payable, Kyle 2020B 2363 · Accrued Int Payable, SM 2020C 2364 · Accrued Int Payable, Buda 2020D	1.31 3,799.72 9,067.00 2,473.00 42,151.49 330,643.18 16,582.44 24,385.69 66,513.86 60,665.64 47,915.56 6,805.75 155,204.70 141,625.89 112,898.66 16,009.42 179,904.48 164,055.64 114,240.70 16,178.75
Total 2350 · Accrued Interest Payable	1,122,987.18
Total Other Current Liabilities  Total Current Liabilities	1,511,122.88 6,931,861.68
Long Term Liabilities  2501 · Bond Payable, CRWA Series 2015A 2502 · Bond Payable, Kyle Series 2015B 2503 · Bond Payable, CRWA Series 2017A 2504 · Bond Payable, Kyle Series 2017B 2505 · Bond Payable, SM Series 2017C 2506 · Bond Payable, Buda Series 2017D 2507 · Bond Payable, CRWA Series 2019A 2508 · Bond Payable, Kyle Series 2019B 2509 · Bond Payable, SM Series 2019C 2510 · Bond Payable, Buda Series 2019D 2511 · Bond Payable, CRWA Series 2020A 2512 · Bond Payable, Kyle Series 2020B 2513 · Bond Payable, SM Series 2020C 2514 · Bond Payable, Buda Series 2020D	2,840,000.00 2,980,000.00 8,805,000.00 8,030,000.00 9,265,000.00 1,315,000.00 25,040,000.00 22,845,000.00 27,815,000.00 36,755,000.00 33,520,000.00 41,765,000.00 5,915,000.00
Total Long Term Liabilities	230,835,000.00
Total Liabilities	237,766,861.68

7:06 AM 01/14/23 **Accrual Basis** 

### **Alliance Regional Water Authority** Balance Sheet As of October 31, 2022

Oct 31, 22
7,521,343.98
112,122,195.51
-144,479.63
119,499,059.86
357,265,921.54

#### Alliance Regional Water Authority Profit Loss / Budget vs. Actual For the One Month and One Month Ended October 31, 2022

	October 2022	October 2022 October 2022	Annual Budget	Over/Under Budget	% of Annual Budget
Ordinary Income/Expense					
Income					
4010 · Project Contribution  4011 · City of San Marcos	0.00	0.00	6,524,195.50	-6,524,195.50	0.0%
4012 · City of Kyle	0.00	0.00	4,499,330.50	-4,499,330.50	0.0%
4013 · City of Buda	0.00	0.00	928,392.50	-928,392.50	0.0%
4014 · Canyon Regional Water Authority	0.00	0.00	4,988,321.50	-4,988,321.50	0.0%
4015 · GBRA	0.00	0.00		0.00	0.0%
Total 4010 · Project Contribution	0.00	0.00	16,940,240.00	-16,940,240.00	0.0%
4200 · Shared Water	0.00	0.00	0.00	0.00	0.0%
4210 · Shared Water, City of Buda 4211 · Shared Water, County Line SUD	0.00	0.00 0.00	0.00 0.00	0.00	0.0% 0.0%
Total 4200 · Shared Water	0.00	0.00	0.00	0.00	0.0%
4250 · Non Potable Water Sales	0.00	0.00	0.00	0.00	0.0%
4300 · Broadway Interest Income					
4311 · City of San Marcos	245.51	245.51	1,250.00	-1,004.49	19.64%
4312 · City of Kyle	265.22	265.22	980.00	-714.78	27.06%
4313 · City of Buda	23.63	23.63	175.00	-151.37	13.5%
4314 · Canyon Regional Water Authority	407.17	407.17	1,075.00	-667.83	37.88%
Total 4300 · Broadway Interest Income	941.53	941.53	3,480.00	-2,538.47	27.06%
4350 · Escrow Accounts Income					
4351 · BOKF, CRWA Series 2015A	576.70	576.70	0.00	576.70	100.0%
4352 · BOKF, Kyle Series 2015B	382.00	382.00	0.00	382.00	100.0%
4357 · BOKF, CRWA Series 2019A	3,064.49 2,794.65	3,064.49 2,794.65	0.00 0.00	3,064.49	100.0% 100.0%
4358 · BOKF, Kyle Series 2019B 4359 · BOKF, SM Series 2019C	2,794.65 3,557.77	2,794.65 3,557.77	0.00	2,794.65 3,557.77	100.0%
4360 · BOKF, Buda Series 2019D	503.50	503.50	0.00	503.50	100.0%
4361 · BOKF, CRWA Series 2020A	41,398.55	41,398.55	0.00	41,398.55	100.0%
4362 · BOKF, CRWA Series 2020A-LM67	14,364.91	14,364.91	0.00	14,364.91	100.0%
4363 · BOKF, Kyle Series 2020B	37,751.14	37,751.14	0.00	37,751.14	100.0%
4364 · BOKF, Kyle Series 2020B-LM68	13,090.96	13,090.96	0.00	13,090.96	100.0%
4365 · BOKF, SM Series 2020C	48,116.16	48,116.16	0.00	48,116.16	100.0%
4366 · BOKF, SM Series 2020C-LM69	16,671.39	16,671.39	0.00	16,671.39	100.0%
4367 · BOKF, Buda Series 2020D	6,647.07	6,647.07	0.00	6,647.07	100.0%
4368 · BOKF, Buda Series 2020D-LM70	2,349.66	2,349.66	0.00	2,349.66	100.0%
Total 4350 · Escrow Accounts Income	191,268.95	191,268.95	0.00	73,784.28	100.0%
4370 · TexStar Interest Income	E2 047 60	F2 047 60	21 500 00	21 447 60	246 270/
4371 · City of San Marcos 4372 · City of Kyle	52,947.60 41,593.25	52,947.60 41,593.25	21,500.00 16,900.00	31,447.60 24,693.25	246.27% 246.11%
4373 · City of Buda	7,500.66	7,500.66	3,050.00	4,450.66	245.92%
4374 · Canyon Regional Water Authority	45,609.36	45,609.36	18,500.00	27,109.36	246.54%
Total 4370 · TexStar Interest Income	147,650.87	147,650.87	59,950.00	87,700.87	246.29%
4901 · Miscellaneous Income	30,940.00	30,940.00	35,000.00	-4,060.00	88.4%
Total Income	370,801.35	370,801.35	17,038,670.00	-16,785,353.32	2.18%
Expenses					
6000 · Groundwater Reservation Costs	19,056.73	19,056.73	1,520,470.50	-1,501,413.77	1.25%
6010 · Shared Water Costs					
6015 · Shared Water, City of Kyle	4,664.92	4,664.92	0.00	4,664.92	100.0%
6020 · Shared Water,City of San Marcos	39,447.71	39,447.71	0.00	39,447.71	100.0%
Total 6010 · Shared Water Costs	44,112.63	44,112.63	0.00	44,112.63	100.0%
6200 · Plant Operations & Maintenance					
6201 · O&M, General	0.00	0.00	9,000.00	-9,000.00	0.0%
6240 · O&M, Buda BPS	275.77	275.77	23,750.00	-23,474.23	1.16%
Total 6200 · Plant Operations & Maintenance	275.77	275.77	32,750.00	-32,474.23	0.84%
7125 · Auditing fees	0.00	0.00	13,000.00	-13,000.00	0.0%
7210 · Bank Fees  7220 · Escrow and Paying Agent Fees	382.48 0.00	382.48 0.00	4,000.00 60,000.00	-3,617.52 -60,000.00	9.56% 0.0%
7250 · Interest Expense	0.00	0.00	00,000.00	-00,000.00	0.070
7250-51 · Interest Expense - CRWA 2015A	4,737.84	4,737.84	56,854.00	-52,116.16	8.33%
7250-52 · Interest Expense - Kyle 2015B	6,967.34	6,967.34	83,608.00	-76,640.66	8.33%
7250-53 · Interest Expense - CRWA 2017A	19,003.96	19,003.96	228,047.00	-209,043.04	8.33%
7250-54 · Interest Expense - Kyle 2017B	17,333.04	17,333.04	207,996.00	-190,662.96	8.33%
7250-55 · Interest Expense - SM 2017C	13,690.16	13,690.16	164,282.00	-150,591.84	8.33%
7250-56 · Interest Expense - Buda 2017D	1,944.50	1,944.50	23,334.00	-21,389.50	8.33%
7250-57 · Interest Expense - CRWA 2019A	44,344.20	44,344.20	532,130.00	-487,785.80	8.33%
7250-58 · Interest Expense - Kyle 2019B	40,464.54	40,464.54	485,574.00	-445,109.46	8.33%
7250-59 · Interest Expense - SM 2019C	32,256.76	32,256.76	387,081.00	-354,824.24	8.33%
7250-60 · Interest Expense - Buda 2019D	4,574.12	4,574.12	54,889.50	-50,315.38	8.33%
7250-61 · Interest Expense - CRWA 2020A	51,401.28	51,401.28	616,815.50	-565,414.22	8.33%
7250-62 · Interest Expense - Kyle 2020B	46,873.04	46,873.04	562,476.50	-515,603.46	8.33%
7250-63 · Interest Expense - SM 2020C	32,640.20	32,640.20	391,682.50	-359,042.30	8.33%
7250-64 · Interest Expense - Buda 2020D	4,622.50	4,622.50	55,470.00	-50,847.50	8.33%
7250-65 · Interest Expense - CRWA 2022A	0.00	0.00	375,000.00	-375,000.00	0.0%
7250-66 · Interest Expense - Kyle 2022B	0.00	0.00	340,000.00	-340,000.00	0.0%
7250-67 · Interest Expense - SM 2022C	0.00	0.00	340,000.00	-340,000.00	0.0%
7250-68 · Interest Expense - Buda 2022D	000.050.10	0.00	50,000.00	-50,000.00	0.0%
Total 7250 · Interest Expense	320,853.48	320,853.48	4,955,240.00	-4,634,386.52	6.48%

#### Alliance Regional Water Authority Profit Loss / Budget vs. Actual For the One Month and One Month Ended October 31, 2022

	October 2022	October 2022 October 2022	Annual Budget	Over/Under Budget	% of Annual Budget
7325 · Dues	1,425.00	1.425.00	9.000.00	-7.575.00	15.83%
7350 · Insurance - Liability, E&O	0.00	0.00	7,000.00	-7,000.00	0.0%
7400 · Legal Fees	0.00	0.00	125,000.00	-125,000.00	0.0%
7410 · Newspaper Public Notices	0.00	0.00	2,000.00	-2,000.00	0.0%
7425 · Contract Services-Lobbyist	0.00	0.00	60,000.00	-60,000.00	0.0%
7430 · Agency Mgmt Public Relations	1,137.13	1,137.13	60,000.00	-58,862.87	1.9%
7440 · Region L Contributions	0.00	0.00	1,500.00	-1,500.00	0.0%
7450 · Permit & Fees	90,089.86	90,089.86	91,000.00	-910.14	99.0%
7500 · Supplies	1,688.44	1,688.44	29,000.00	-27,311.56	5.82%
7600 · Telephone, Telecommunications	126.31	126.31	3,800.00	-3,673.69	3.32%
7700 · Travel, Conferences & Meetings	43.84	43.84	5,000.00	-4,956.16	0.88%
7800 · Employee Expenses					
7810 · Salaries and wages	28,042.28	28,042.28	554,861.11	-526,818.83	5.05%
7820 · Auto Allowance	969.24	969.24	12,600.00	-11,630.76	7.69%
7821 · Phone Allowance	207.70	207.70	2,700.00	-2,492.30	7.69%
7830 · Payroll taxes	1,752.09	1,752.09	40,892.93	-39,140.84	4.29%
7840 · Employee Insurance	2,663.59	2,663.59	62,582.28	-59,918.69	4.26%
7850 · Retirement	2,454.41	2,454.41	48,463.68	-46,009.27	5.06%
7860 · Licenses & Permits	0.00	0.00	3,700.00	-3,700.00	0.0%
7865 · Mileage Reimbursement	0.00	0.00	2,500.00	-2,500.00	0.0%
7867 · Training	0.00	0.00	0.00	0.00	0.0%
7870 · Employee Expenses, Other	0.00	0.00	7,000.00	-7,000.00	0.0%
Total 7800 · Employee Expenses	36,089.31	36,089.31	735,300.00	-699,210.69	4.91%
Total Expenses	515,280.98	515,280.98	7,654,060.50	-7,138,779.52	6.73%
Net Ordinary Income	-144,479.63	-144,479.63	9,384,609.50	-9,646,573.80	-1.54%
Other Income/Expense					
Other Expense					
8550 · Bond Principal					
8550-51 · Bond Principal - CRWA 2015A	0.00	0.00	195,000.00	-195,000.00	0.0%
8550-52 · Bond Principal - Kyle 2015	0.00	0.00	95,000.00	-95,000.00	0.0%
8550-53 · Bond Principal - CRWA 2017A	0.00	0.00	270,000.00	-270,000.00	0.0%
8550-54 · Bond Principal - Kyle 2017B	0.00	0.00	245,000.00	-245,000.00	0.0%
8550-55 · Bond Principal - SM 2017C	0.00	0.00	555,000.00	-555,000.00	0.0%
8550-56 · Bond Principal - Buda 2017D	0.00	0.00	80,000.00	-80,000.00	0.0%
8550-57 · Bond Principal - CRWA 2019A	0.00	0.00	755,000.00	-755,000.00	0.0%
8550-58 · Bond Principal - Kyle 2019B	0.00	0.00	690,000.00	-690,000.00	0.0%
8550-59 · Bond Principal - SM 2019C	0.00	0.00	1,510,000.00	-1,510,000.00	0.0%
8550-60 · Bond Principal - Buda 2019D	0.00	0.00	215,000.00	-215,000.00	0.0%
8550-61 · Bond Principal - CRWA 2020A	0.00	0.00	1,110,000.00	-1,110,000.00	0.0%
•					
8550-62 · Bond Principal - Kyle 2020B	0.00	0.00	1,015,000.00	-1,015,000.00	0.0%
8550-63 · Bond Principal - SM 2020C	0.00	0.00	2,190,000.00	-2,190,000.00	0.0%
8550-64 · Bond Principal - Buda 2020D	0.00	0.00	310,000.00	-310,000.00	0.0%
Total 8550 · Bond Principal	0.00	0.00	9,235,000.00	-9,235,000.00	0.0%
Total Other Expense	0.00	0.00	9,235,000.00	-9,235,000.00	0.0%
Net Other Income	0.00	0.00	-9,235,000.00	9,235,000.00	0.0%
Net Income	-144,479.63	-144,479.63	149,609.50	-294,089.13	-96.57%

# Alliance Regional Water Authority Chase VISA Credit Card Transactions October 2022

Type	Date	Name	Split	Amount	Balance
006 · Chase Bank VISA	Card				3,597.76
Credit Card Charge	09/25/2022	Adobo Acropro	7500 · Supplies	16.99	3,614.75
Credit Card Charge	09/26/2022	Squarespace Inc	7500 · Supplies	31.39	3,646.14
Credit Card Charge	09/27/2022	UPS Store	7500 · Supplies	6.00	3,652.14
Credit Card Charge	09/29/2022	Texas Water Conservation	7325 · Dues	1,663.00	5,315.14
Credit Card Charge	09/29/2022	UPS Store	7500 · Supplies	18.00	5,333.14
Credit Card Charge	09/29/2022	Lockhart Post Register	1440-22 · Phase 1B Seg	448.47	5,781.61
Credit Card Charge	09/29/2022	Solve Networks	7500 · Supplies	205.00	5,986.6
Credit Card Charge	09/30/2022	Intuit	7500 · Supplies	541.25	6.527.86
Credit Card Charge	09/30/2022	Pedernales Electric	6201 · O&M, General	535.86	7,063.72
Credit Card Charge	09/30/2022	Verizon	7600 · Telephone, Teleco	126.36	7,190.08
Credit Card Charge	09/30/2022	Home Depot	6240 · O&M, Buda BPS	21.94	7,212.02
Credit Card Charge	10/01/2022	Stamps Com	7500 · Supplies	18.17	7,230.19
Credit Card Charge	10/04/2022	In YCO Gate	6240 · O&M, Buda BPS	187.50	7,417.69
Credit Card Charge	10/05/2022	Intuit	7500 · Supplies	594.29	8.011.98
Credit Card Charge	10/05/2022	Marina Garage	7700 · Travel. Conference	10.00	8.021.98
Credit Card Charge	10/05/2022	A-Line Outdoor Power	6240 · O&M. Buda BPS	26.97	8.048.95
Credit Card Charge	10/06/2022	QT	6240 · O&M, Buda BPS	37.60	8.086.5
Credit Card Charge	10/10/2022	Charterup	7430 · Agency Mgmt Publ	1.137.13	9.223.68
Credit Card Charge	10/10/2022	UPS Store	7500 · Supplies	6.00	9,229.68
Credit Card Charge	10/10/2022	Rackspace	7500 · Supplies	265.45	9.495.13
Credit Card Charge	10/11/2022	Amtek Information	1440-22 · Phase 1B Seg	99.99	9.595.12
Credit Card Charge	10/11/2022	Guadalupe county Fire Mars	1440-30 · Phase 1B Inline	103.00	9.698.12
Credit Card Charge	10/11/2022	Texas Water Conservation	7325 · Dues	1.425.00	11.123.12
Credit Card Charge	10/13/2022	City of New Braunfels	1440-22 · Phase 1B Seg	101.97	11.225.09
Credit Card Charge	10/13/2022	Willscot Mobile Mini	1440-05 · Phase 1A-Cons	651.70	11,876.79
Credit Card Charge	10/13/2022	City of New Braunfels	1440-22 · Phase 1B Seg	3,605.00	15,481.79
Credit Card Charge	10/13/2022	City of New Braunfels	1440-22 · Phase 1B Seg	103.00	15.584.79
Credit Card Charge	10/14/2022	USPS	7500 · Supplies	40.45	15,625.24
Check	10/14/2022	Chase	1005 · Broadway Checkin	-3.597.76	12.027.48
Credit Card Charge	10/16/2022	Squarespace Inc	7500 · Supplies	272.79	12.300.27
Credit Card Charge	10/16/2022	Adobo Acropro	7500 Supplies	16.23	12,316.50
Credit Card Charge	10/16/2022	Rackspace	7500 · Supplies	115.23	12,431.73
Credit Card Charge	10/20/2022	Texas Disposal Systems	1440-05 · Phase 1A-Cons	310.69	12,742.42
Credit Card Charge	10/21/2022	UPS Store	7500 · Supplies	18.00	12,760.42
Credit Card Charge	10/24/2022	HEB	6240 · O&M, Buda BPS	23.70	12,784.12
tal 2006 · Chase Bank V	ISA Card			9,186.36	12,784.12
AL			•	9,186.36	12,784.12



### **Alliance Regional Water Authority**

Financial Statements (Compilation)

For the One Month Ended and Year-to-Date November 30, 2022

# Alliance Regional Water Authority Balance Sheet

	Nov 30, 22
ASSETS	
Current Assets	
Checking/Savings	
1004 · Broadway Bank	
1005 · Broadway Checking (8040)	-666,989.81
1010 · Broadway Savings (4415)	18,439,688.50
Total 1004 · Broadway Bank	17,772,698.69
404F ToyCtor	
1015 · TexStar	9 000 999 51
1015-01 · TexStar (3310) 1015-02 · TexStar (0300)	8,902,888.51 28,218,633.20
·	
Total 1015 · TexStar	37,121,521.71
1050 · Broadway Bank (Reserved)	
1051 · CRWA Debt Service (2785)	608,770.49
1052 · Kyle Debt Service (2787)	419,235.57
1055 · San Marcos Debt Service (6390)	527,875.00
1056 · Buda Debt Service (6391)	92,704.14
Total 1050 · Broadway Bank (Reserved)	1,648,585.20
1100 · Escrow Accounts	
1105 · BOKF, Escrow, CRWA Series 2015A	337,671.52
1106 · BOKF, Escrow, Kyle Series 2015B	223,671.74
1111 · BOKF, Escrow, CRWA Series 2019A	1,794,327.06
1112 · BOKF, Escrow, Kyle Series 2019B	1,636,329.39
1113 · BOKF, Escrow, SM Series 2019C	2,083,153.80
1114 · BOKF, Escrow, Buda Series 2019D	294,807.78
1115 · BOKF, Escrow, CRWA Series 2020A	24,240,067.19
1116 · BOKF, Escrow, CRWA 2020A-LM67	8,411,073.91
1117 · BOKF, Escrow, Kyle Series 2020B	22,104,402.96
1118 · BOKF, Escrow, Kyle 2020B-LM68	7,665,142.83
1119 · BOKF, Escrow, SM Series 2020C	28,173,421.84
1120 · BOKF, Escrow, SM 2020C-LM69	9,761,592.19
1121 · BOKF, Escrow, BUDA Series 2020D	3,892,054.44
1122 · BOKF, Escrow, Buda 2020D-LM70	1,375,794.90
1123 · BOKF, Escrow, CRWA Series 2022A	14,557,527.00
1124 · BOKF, Escrow, Kyle Series 2022B	13,265,757.00
1125 · BOKF, Escrow, SM 2022C	16,926,507.00
1126 · BOKF, Escrow, Buda Series 2022D	2,360,797.00
Total 1100 · Escrow Accounts	159,104,099.55
Total Checking/Savings	215,646,905.15
Total Current Assets	215,646,905.15
Fixed Assets	
1405 · Engineering & Construction Cost	2,402,294.20
1420 · Projects in Progress (Cash)	
1420-01 · Legal Support	64,673.27
1420-02 Hydrogelogic Support	206,830.58
1420-03 · PCCD Permitting	105,095.16
1420-04 · Kyle Water Model	25,000.00
1420-11 · Legal Support, GBRA	45,251.01
Total 1420 · Projects in Progress (Cash)	446,850.02
Total 1420 - Flojects III Flogless (Casil)	440,030.02

# Alliance Regional Water Authority Balance Sheet

	Nov 30, 22
1430 · Projects in Progress Eng (Cash)	
1430-02 · Engineering - Plumbing Plan	17,663.79
1430-03 · Engineering Fees-ROW	11,594.69
1430-05 · Engineering - Rate Study	50,760.00
1430-06 · DPR Study	59,880.00
1430-07 · Alignment Study	261,120.80
1430-08 · Prelim Engineering-Well Field	65,586.00
1430-09 · GCUWCD Monitoring Wells	129,175.39
1430-10 · 2017 SWIFT Funding Apps	23,107.96
1430-10 Blanco Basin WW	84,189.00
1430-11 Bianco Basin WWW	107.761.14
1430-12 · Phase 1B Programming 1430-13 · ARWA-GBRA MOU Study	15,000.00
1430-13 · ARWA-GBRA MOD Study	59,840.62
	·
Total 1430 · Projects in Progress Eng (Cash)	885,679.39
1440 · Projects in Prog Eng. (Finance)	F40 000 04
1440-01 Engineering-Phase 1A Pipeline	540,838.84
1440-02 · Engineering-Phase 1A Pump Stat	1,001,947.66
1440-03 · Engineering-ROW Acquisition	405,264.67
1440-04 Phase 1A Const Observation	1,130,193.56
1440-05 · Phase 1A-Construction Trailer	72,652.90
1440-06 · Phase 1A Segment A Construction	1,734,150.32
1440-07 · Phase 1A BPS Construction	5,142,172.37
1440-08 · Phase 1A Segment B Construction	3,980,928.06
1440-15 · Land Acquisition Phase 1B	36,434,534.17
1440-16 · Phase 1B-Owners Rep	11,477,118.88
1440-17 · Phase 1B Environmental	3,636,275.53
1440-18 · Phase 1B Segment A Design	3,019,231.58
1440-19 · Phase 1B Segment B Design	2,844,021.71
1440-20 · Phase 1B Segment C Design	3,754,591.33
1440-21 · Phase 1B Segment D Design	2,734,106.94
1440-22 · Phase 1B Segment E Design	2,185,908.02
1440-23 · Phase 1B Land Attorney	3,092,981.82
1440-24 · Phase 1B Hydrogeology	540,941.00
1440-25 · Phase 1B WTP Design	5,420,004.70
1440-26 · Raw Water Infr.	1,610,337.25
1440-27 · Phase 1B Program Survey	3,339,786.41
1440-28 Phase 1B BPS Design	2,881,222.97
1440-29 · GVEC Construction-in-Aid	1,740,143.30
1440-30 · Phase 1B Inline Tanks	440,447.06
1440-31 · Construction Mgmt & Inspection	5,013,404.51
1440-32 Phase 1B Construction ARWA Only	3,980,500.95
1440-33 · SCADA Programming	395,225.60
1440-34 · Materials Testing	359,425.93
1440-35 · Shared Construction	70,044,210.88
Total 1440 · Projects in Prog Eng. (Finance)	178,952,568.92
1447 · Land & Easements	938,215.70
1448 · Capitalized Interest	450,000,00
1448-51 · Cap Interest, CRWA Series 2015A	152,369.03
1448-52 · Cap Interest, Kyle Series 2015B	222,143.28
1448-53 · Cap Interest, CRWA Series 2017A	127,269.80
1448-54 · Cap Interest, Kyle Series 2017B	116,100.88
1448-55 · Cap Interest, SM Series 2017C	65,904.35
1448-56 · Cap Interest, Buda Series 2017D	9,576.21
Total 1448 · Capitalized Interest	693,363.55
Total Fixed Assets	184,318,971.78

# Alliance Regional Water Authority Balance Sheet

	Nov 30, 22
Other Assets 1900 · Deferred Outflow	42,509.25
Total Other Assets	42,509.25
TOTAL ASSETS	400,008,386.18
LIABILITIES & EQUITY Liabilities	
Current Liabilities Accounts Payable	
2000 · Accounts Payable	855,022.91
Total Accounts Payable	855,022.91
Credit Cards 2006 · Chase Bank VISA Card	3,953.24
Total Credit Cards	3,953.24
Other Current Liabilities	
2100 · Payroll Liabilities 2102 · 401(a) Liability	1.10
2102 · 401(a) Liability 2103 · Net Pension Liability	3,683.41 9,067.00
2104 · Pension Deferred Inflows	2,473.00
2106 · Accrued Vacation	42,151.49
2300 · Accrued Costs	330,643.18
2350 · Accrued Interest Payable	
2351 · Accrued Int Payable, CRWA 2015A	21,320.28
2352 · Accrued Int Payable, Kyle 2015B 2353 · Accrued Int Payable, CRWA 2017A	31,353.03 85,517.82
2353 · Accrued int Payable, CRWA 2017A 2354 · Accrued Int Payable, Kyle 2017B	77,998.68
2355 · Accrued Int Payable, Nyle 2017D	61,605.72
2356 · Accrued Int Payable, Buda 2017D	8,750.25
2357 · Accrued Int Payable, CRWA 2019A	199,548.90
2358 Accrued Int Payable, Kyle 2019B	182,090.43
2359 Accrued Int Payable, SM 2019C	145,155.42
2360 · Accrued Int Payable, Buda 2019D	20,583.54
2361 · Accrued Int Payable, CRWA 2020A	231,305.76
2362 · Accrued Int Payable, Kyle 2020B 2363 · Accrued Int Payable, SM 2020C	210,928.68 146,880.90
2364 · Accrued Int Payable, SM 20200	20,801.25
2365 · Accrued Int Payable, Buda 2020b	26,127.68
2366 · Accrued Int Payable, Kyle 2022B	23,910.47
2367 · Accrued Int Payable, SM 2022C	24,333.25
2368 · Accrued Int Payable, Buda 2022D	3,448.31
Total 2350 · Accrued Interest Payable	1,521,660.37
Total Other Current Liabilities	1,909,679.55
Total Current Liabilities	2,768,655.70
Long Term Liabilities 2501 · Bond Payable, CRWA Series 2015A	2 240 000 00
2502 · Bond Payable, Kyle Series 2015B	2,840,000.00 2,980,000.00
2503 · Bond Payable, CRWA Series 2017A	8,805,000.00
2504 · Bond Payable, Kyle Series 2017B	8,030,000.00
2505 · Bond Payable, SM Series 2017C	9,265,000.00
2506 Bond Payable, Buda Series 2017D	1,315,000.00
2507 · Bond Payable, CRWA Series 2019A	25,040,000.00
2508 · Bond Payable, Kyle Series 2019B	22,845,000.00
2509 · Bond Payable, SM Series 2019C	27,815,000.00
2510 · Bond Payable, Buda Series 2019D 2511 · Bond Payable, CRWA Series 2020A	3,945,000.00 36,755,000.00
2511 · Bond Payable, CRWA Series 2020A 2512 · Bond Payable, Kyle Series 2020B	33,520,000.00
2512 · Bond Payable, Ryle Series 2020B 2513 · Bond Payable, SM Series 2020C	41,765,000.00
2514 · Bond Payable, Buda Series 2020D	5,915,000.00
2515 · Bond Payable, CRWA 2022A	14,830,000.00

7:25 AM 01/14/23 Accrual Basis

# Alliance Regional Water Authority Balance Sheet

	Nov 30, 22
2516 · Bond Payable, Kyle 2022B 2517 · Bond Payable, SM 2022C 2518 · Bond Payable, Buda 2022D	13,520,000.00 17,210,000.00 2,440,000.00
Total Long Term Liabilities	278,835,000.00
Total Liabilities	281,603,655.70
Equity 2925 · Net Investment in Capital Asset 2950 · Retained Earnings Net Income	7,521,343.98 112,122,195.51 -1,238,809.01
Total Equity	118,404,730.48
TOTAL LIABILITIES & EQUITY	400,008,386.18

#### Alliance Regional Water Authority Profit Loss / Budget vs. Actual For the One Month and Two Months Ended November 30, 2022

_	November 2022	October 2022 November 2022	Annual Budget	Over/Under Budget	% of Annual Budge
inary Income/Expense			_		
4010 · Project Contribution					
4011 · City of San Marcos	0.00	0.00	6,524,195.50	-6,524,195.50	0.09
4012 · City of Kyle	0.00	0.00	4,499,330.50	-4,499,330.50	0.09
4013 · City of Buda	0.00	0.00	928,392.50	-928,392.50	0.09
4014 · Canyon Regional Water Authority 4015 · GBRA	0.00	0.00 0.00	4,988,321.50	-4,988,321.50 0.00	0.09
Total 4010 · Project Contribution	0.00	0.00	16,940,240.00	-16,940,240.00	0.09
4200 · Shared Water			,	,,	
4210 · Shared Water, City of Buda	19,326.00	19,326.00	0.00	19,326.00	100.09
4211 · Shared Water, County Line SUD	0.00	0.00	0.00	0.00	0.09
Total 4200 · Shared Water	19,326.00	19,326.00	0.00	19,326.00	100.0
4250 · Non Potable Water Sales	3,166.83	3,166.83	0.00	3,166.83	100.0
4300 · Broadway Interest Income	4 004 00	4 507 44	4.050.00	017.11	405.07
4311 · City of San Marcos 4312 · City of Kyle	1,321.60 1,050.25	1,567.11 1,315.47	1,250.00 980.00	317.11 335.47	125.37 134.23
4313 · City of Buda	150.30	173.93	175.00	-1.07	99.39
4314 · Canyon Regional Water Authority	1,411.14	1,818.31	1,075.00	743.31	169.15
Total 4300 · Broadway Interest Income	3,933.29	4,874.82	3,480.00	1,394.82	140.08
4350 · Escrow Accounts Income					
4351 · BOKF, CRWA Series 2015A	770.86	1,347.56	0.00	1,347.56	100.0
4352 · BOKF, Kyle Series 2015B	510.62	892.62	0.00	892.62	100.0
4357 · BOKF, CRWA Series 2019A	4,096.21	7,160.70	0.00	7,160.70	100.0
4358 · BOKF, Kyle Series 2019B	3,735.52	6,530.17 8 313 33	0.00	6,530.17	100.0 100.0
4359 · BOKF, SM Series 2019C 4360 · BOKF, Buda Series 2019D	4,755.56 673.00	8,313.33 1,176.50	0.00 0.00	8,313.33 1,176.50	100.0
4361 · BOKF, CRWA Series 2020A	55,337.14	96,735.69	0.00	96,735.69	100.0
4362 · BOKF, CRWA Series 2020A-LM67	19,201.47	33,566.38	0.00	33,566.38	100.0
4363 · BOKF, Kyle Series 2020B	50,461.67	88,212.81	0.00	88,212.81	100.0
4364 · BOKF, Kyle Series 2020B-LM68	17,498.59	30,589.55	0.00	30,589.55	100.0
4365 · BOKF, SM Series 2020C	64,316.50	112,432.66	0.00	112,432.66	100.0
4366 · BOKF, SM Series 2020C-LM69	22,284.53	38,955.92	0.00	38,955.92	100.0
4367 · BOKF, Buda Series 2020D	8,885.08	15,532.15	0.00	15,532.15	100.0
4368 · BOKF, Buda Series 2020D-LM70	3,140.77	5,490.43	0.00	5,490.43	100.0
Total 4350 · Escrow Accounts Income 4370 · TexStar Interest Income	255,667.52	446,936.47	0.00	172,411.16	100.0
4371 · City of San Marcos	58,348.51	111,296.11	21,500.00	89,796.11	517.66
4372 · City of Kyle	45,835.95	87,429.20	16,900.00	70,529.20	517.33
4373 · City of Buda	8,265.76	15,766.42	3,050.00	12,716.42	516.93
4374 · Canyon Regional Water Authority	50,261.73	95,871.09	18,500.00	77,371.09	518.22
Total 4370 · TexStar Interest Income	162,711.95	310,362.82	59,950.00	250,412.82	517.7
4901 · Miscellaneous Income	0.00	30,940.00	35,000.00	-4,060.00	88.4
Total Income	444,805.59	815,606.94	17,038,670.00	-16,497,588.37	4.79
Expenses					
6000 · Groundwater Reservation Costs	175,146.07	194,202.80	1,520,470.00	-1,326,267.20	12.77
6010 · Shared Water Costs	4.700.40	0.074.00	2.00	0.074.00	400.0
6015 · Shared Water, City of Kyle 6020 · Shared Water,City of San Marcos	4,709.46 57,390.77	9,374.38 96,838.48	0.00 0.00	9,374.38 96,838.48	100.0 100.0
Total 6010 · Shared Water Costs	62,100.23	106,212.86	0.00	106,212.86	100.0
6200 · Plant Operations & Maintenance	02,100.20	100,212.00	0.00	100,212.00	100.0
6201 · O&M, General	525.16	525.16	9,000.00	-8,474.84	5.84
6240 · O&M, Buda BPS	15.31	291.08	23,750.00	-23,458.92	1.23
Total 6200 · Plant Operations & Maintenance	540.47	816.24	32,750.00	-31,933.76	2.49
7125 · Auditing fees	0.00	0.00	13,000.00	-13,000.00	0.0
7210 · Bank Fees	136.07	518.55	4,000.00	-3,481.45	12.96
7220 · Escrow and Paying Agent Fees	1,400.00	1,400.00	60,000.00	-58,600.00	2.33
7240 · Bond Issue Costs					
7240-15 · Bond Issue Costs - CRWA 2022A	262,623.00	262,623.00	0.00	262,623.00	100.0
7240-16 · Bond Issue Costs - Kyle 2022B 7240-17 · Bond Issue Costs - SM 2022C	244,393.00 273,643.00	244,393.00 273,643.00	0.00 0.00	244,393.00 273,643.00	100.0 100.0
7240-17 * Bond Issue Costs - SM 20220	76,413.00	76,413.00	0.00	76,413.00	100.0
Total 7240 · Bond Issue Costs	857,072.00	857,072.00	0.00	857,072.00	100.0
7250 · Interest Expense	,	,		,	
7250-51 · Interest Expense - CRWA 2015A	4,737.84	9,475.68	56,854.00	-47,378.32	16.67
7250-52 · Interest Expense - Kyle 2015B	6,967.34	13,934.68	83,608.00	-69,673.32	16.67
7250-53 · Interest Expense - CRWA 2017A	19,003.96	38,007.92	228,047.00	-190,039.08	16.6
7250-54 · Interest Expense - Kyle 2017B	17,333.04	34,666.08	207,996.00	-173,329.92	16.6
7250-55 · Interest Expense - SM 2017C	13,690.16	27,380.32	164,282.00	-136,901.68	16.6
7250-56 · Interest Expense - Buda 2017D	1,944.50	3,889.00	23,334.00	-19,445.00	16.6
7250-57 · Interest Expense - CRWA 2019A	44,344.20	88,688.40	532,130.00	-443,441.60	16.6
7250-58 · Interest Expense - Kyle 2019B	40,464.54	80,929.08	485,574.00	-404,644.92	16.6
7250-59 · Interest Expense - SM 2019C	32,256.76	64,513.52	387,081.00	-322,567.48	16.67
7250-60 · Interest Expense - Buda 2019D	4,574.12	9,148.24	54,889.50 616.815.50	-45,741.26 514.012.04	16.67
7250-61 · Interest Expense - CRWA 2020A 7250-62 · Interest Expense - Kyle 2020B	51,401.28 46,873.04	102,802.56 93,746.08	616,815.50 562,476.50	-514,012.94 -468,730.42	16.67 16.67
7250-63 · Interest Expense - Kyle 2020C	32,640.20	65,280.40	391,682.50	-326,402.10	16.67
1200-00 Interest Expelled - SW 20200	02,040.20	28	091,002.00	-020,402.10	10.0

#### Alliance Regional Water Authority Profit Loss / Budget vs. Actual For the One Month and Two Months Ended November 30, 2022

	November 2022	October 2022 November 2022	Annual Budget	Over/Under Budget	% of Annual Budget
7250-64 · Interest Expense - Buda 2020D	4,622.50	9,245.00	55,470.00	-46,225.00	16.67%
7250-65 · Interest Expense - CRWA 2022A	26,127.68	26,127.68	375,000.00	-348,872.32	6.97%
7250-66 · Interest Expense - Kyle 2022B	23,910.47	23,910.47	340,000.00	-316,089.53	7.03%
7250-67 · Interest Expense - SM 2022C	24,333.25	24,333.25	340,000.00	-315,666.75	7.16%
7250-68 · Interest Expense - Buda 2022D	3,448.31	3,448.31	50,000.00	-46,551.69	6.9%
Total 7250 · Interest Expense	398,673.19	719,526.67	4,955,240.00	-4,235,713.33	14.52%
7325 · Dues	0.00	1,425.00	9,000.00	-7,575.00	15.83%
7350 · Insurance - Liability, E&O	3,820.04	3,820.04	7,000.00	-3,179.96	54.57%
7400 · Legal Fees	0.00	0.00	125,000.00	-125,000.00	0.0%
7410 · Newspaper Public Notices	0.00	0.00	2,000.00	-2,000.00	0.0%
7425 · Contract Services-Lobbyist	5,000.00	5,000.00	60,000.00	-55,000.00	8.33%
7430 · Agency Mgmt Public Relations	0.00	1,137.13	60,000.00	-58,862.87	1.9%
7440 · Region L Contributions	0.00	0.00	1,500.00	-1,500.00	0.0%
7450 · Permit & Fees	0.00	90,089.86	91,000.00	-910.14	99.0%
7500 · Supplies	530.68	2,219.12	29,000.00	-26,780.88	7.65%
7600 · Telephone, Telecommunications	0.00	126.31	3,800.00	-3,673.69	3.32%
7700 · Travel, Conferences & Meetings	109.22	153.06	5,000.00	-4,846.94	3.06%
7800 · Employee Expenses					
7810 · Salaries and wages	27,174.22	55,216.50	554,861.11	-499,644.61	9.95%
7820 · Auto Allowance	969.24	1,938.48	12,600.00	-10,661.52	15.39%
7821 · Phone Allowance	207.70	415.40	2,700.00	-2,284.60	15.39%
7830 · Payroll taxes	1,210.75	2,962.84	40,892.93	-37,930.09	7.25%
7840 · Employee Insurance	2,663.59	5,327.18	62,582.28	-57,255.10	8.51%
7850 · Retirement	2,381.50	4,835.91	48,463.68	-43,627.77	9.98%
7860 · Licenses & Permits	0.00	0.00	3,700.00	-3,700.00	0.0%
7865 · Mileage Reimbursement	0.00	0.00	2,500.00	-2,500.00	0.0%
7867 · Training	0.00	0.00	0.00	0.00	0.0%
7870 · Employee Expenses, Other	0.00	0.00	7,000.00	-7,000.00	0.0%
Total 7800 · Employee Expenses	34,607.00	70,696.31	735,300.00	-664,603.69	9.62%
Total Expenses	1,539,134.97	2,054,415.95	7,654,060.00	-6,458,116.05	26.84%
Net Ordinary Income	-1,094,329.38	-1,238,809.01	9,384,610.00	-10,039,472.32	-13.2%
Other Income/Expense					
Other Expense					
8550 · Bond Principal					
8550-51 · Bond Principal - CRWA 2015A	0.00	0.00	195,000.00	-195,000.00	0.0%
8550-52 · Bond Principal - Kyle 2015	0.00	0.00	95,000.00	-95,000.00	0.0%
8550-53 · Bond Principal - CRWA 2017A	0.00	0.00	270,000.00	-270,000.00	0.0%
8550-54 · Bond Principal - Kyle 2017B	0.00	0.00	245,000.00	-245,000.00	0.0%
8550-55 · Bond Principal - SM 2017C	0.00	0.00	555,000.00	-555,000.00	0.0%
8550-56 · Bond Principal - Buda 2017D	0.00	0.00	80,000.00	-80,000.00	0.0%
8550-57 · Bond Principal - CRWA 2019A	0.00	0.00	755,000.00	-755,000.00	0.0%
8550-58 · Bond Principal - Kyle 2019B	0.00	0.00	690,000.00	-690,000.00	0.0%
8550-59 · Bond Principal - SM 2019C	0.00	0.00	1,510,000.00	-1,510,000.00	0.0%
8550-60 · Bond Principal - Buda 2019D	0.00	0.00	215,000.00	-215,000.00	0.0%
8550-61 · Bond Principal - CRWA 2020A	0.00	0.00	1,110,000.00	-1,110,000.00	0.0%
•					
8550-62 · Bond Principal - Kyle 2020B	0.00	0.00	1,015,000.00	-1,015,000.00	0.0%
8550-63 · Bond Principal - SM 2020C	0.00	0.00	2,190,000.00	-2,190,000.00	0.0%
8550-64 · Bond Principal - Buda 2020D	0.00	0.00	310,000.00	-310,000.00	0.0%
Total 8550 · Bond Principal	0.00	0.00	9,235,000.00	-9,235,000.00	0.0%
Total Other Expense	0.00	0.00	9,235,000.00	-9,235,000.00	0.0%
Net Other Income	0.00	0.00	-9,235,000.00	9,235,000.00	0.0%
Net Income =	-1,094,329.38	-1,238,809.01	149,610.00	-1,243,939.38	-828.03%

# Alliance Regional Water Authority Chase VISA Credit Card Transactions November 2022

Туре	Date	Name	Split	Amount	Balance
2006 · Chase Bank VISA	Card				12,784.12
Credit Card Charge	10/25/2022	Adobo Acropro	7500 · Supplies	16.99	12,801.11
Credit Card Charge	10/26/2022	Squarespace Inc	7500 Supplies	31.39	12,832.50
Credit Card Charge	10/26/2022	Taco Cabana	7700 · Travel, Conf	33.84	12,866.34
Credit Card Charge	10/26/2022	Solve Networks	7500 · Supplies	205.00	13,071.34
Credit Card Charge	10/28/2022	UPS Store	7500 Supplies	18.28	13,089.62
Credit Card Charge	10/30/2022	Verizon	7600 · Telephone, T	126.31	13,215.93
Credit Card Charge	10/31/2022	GoDaddy.com	7500 · Supplies	20.17	13,236.10
Credit Card Charge	10/31/2022	USPS	7500 Supplies	50.00	13,286.10
Credit Card Charge	11/01/2022	Stamps Com	7500 Supplies	18.17	13,304.27
Credit Card Charge	11/02/2022	Fedex	7500 Supplies	55.96	13,360.23
Credit Card Charge	11/02/2022	UPS Store	7500 Supplies	24.00	13,384.23
Credit Card Charge	11/03/2022	Pedernales Electric	6201 · O&M, General	525.16	13,909.39
Credit Card Charge	11/06/2022	Fedex	7500 · Supplies	27.70	13,937.09
Credit Card Charge	11/09/2022	Schlotzsky's	7700 · Travel, Conf	109.22	14,046.31
Credit Card Charge	11/10/2022	Rackspace	7500 · Supplies	265.45	14,311.76
Credit Card Charge	11/10/2022	Home Depot	6240 · O&M, Buda	15.31	14,327.07
Credit Card Charge	11/11/2022	Barton Publications	1440-22 · Phase 1B	1,308.50	15,635.57
Check	11/15/2022	Chase	1005 · Broadway C	-12,784.12	2,851.45
Credit Card Charge	11/15/2022	Willscot Mobile Mini	1440-05 Phase 1A	651.70	3,503.15
Credit Card Charge	11/16/2022	Adobo Acropro	7500 · Supplies	16.23	3,519.38
Credit Card Charge	11/16/2022	Rackspace	7500 · Supplies	117.17	3,636.55
Credit Card Charge	11/17/2022	UPS Store	7500 · Supplies	6.00	3,642.55
Credit Card Charge	11/17/2022	Texas Disposal Systems	1440-05 · Phase 1A	310.69	3,953.24
Total 2006 · Chase Bank V	ISA Card		_	-8,830.88	3,953.24
TAL				-8,830.88	3,953.24

#### **BOARD MEMBER PACKETS**

Wednesday, January 25, 2023 at 3:00 PM County Line SUD Offices, 8870 Camino Real, Kyle, TX 78640

**D.3** Consider approval of the Quarterly Investment Report for the period ending on December 31, 20202. ~ *Graham Moore, P.E., Executive Director* 

#### Attachment(s)

• Quarterly investment report for the period ending December 31, 2022.

#### **Board Decision(s) Needed:**

• Approval of the quarterly financial report for the period ending December 31, 2022.

#### Alliance Regional Water Authority



### Quarterly Investment Report Ending as of December 31, 2022

Submitted by:

Graham Moore - Alliance Regional Water Authority Investment Officer

The following reports are submitted in accordance with the Public Funds Investment Act (Chapter 2256) and the Authority's Investment Policy. The report includes an analysis of the cash accounts and investments, an analysis versus the benchmark and rates of returns for the pooled accounts.

# Alliance Regional Water Authority Quarterly Investment Report September 30, 2022 – December 31, 2022

#### **Portfolio Allocation Analysis**

Portfolio as of September 30, 2022 Portfolio as of December 31, 2022

Beginning Book Value \$176,316,321.35 Beginning Market Value \$176,316,321.35 Unrealized Gain / Loss -0Ending Book Value \$197,982,096.70 Ending Market Value \$197,982,096.70 Accrued Interest \$1,258,619.82

Change in Unrealized Gain/Loss - 0 -

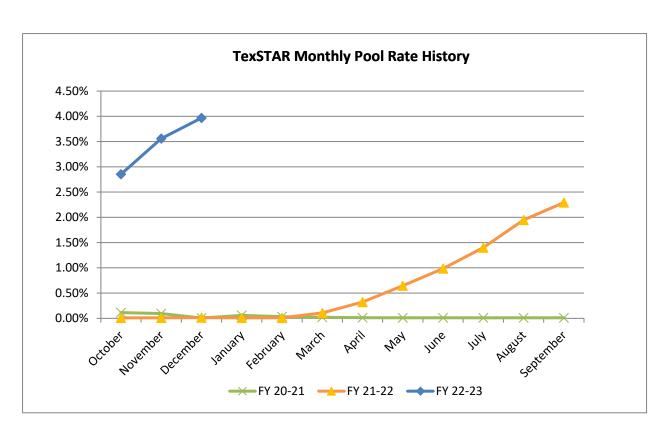
Schedule of Cash Accounts and Investments			
	As of September 30, 2022	As of December 31, 2022	
Funds in Investment Pools			
TexSTAR Balance	\$60,940,168.18	\$35,243,865.95	
Deposits to TexSTAR in Period	\$10,163,882.32	\$0.00	
Accrued Interest	\$191,838.02	\$432,707.06	
Percentage of Total Portfolio	52.30%	17.80%	
Funds in Checking Accounts			
Broadway Balance	\$75,000.00	\$75,000.00	
Deposits to Checking in Period	\$17,981,954.05	\$9,270,120.20	
Percentage of Total Portfolio	0.0%	0.0%	
Funds in Reserve Accounts			
Reserves Balance	\$7,844,488.55	\$1,650,532.54	
Deposits to Reserves in Period	\$4,480,370.43	\$0.00	
Percentage of Total Portfolio	2.5%	0.5%	
Funds in Savings Accounts			
Broadway Balance	\$2,938,549.61	\$1,539,107.18	
Deposits to Savings in Period	\$0.00	\$0.00	
Accrued Interest	\$448.95	\$5,324.37	
Percentage of Total Portfolio	1.4%	0.8%	

BoKF - 2020C (San Marcos)	\$12,483,362.29	\$38,037,236.52
BoKF - 2020B (Kyle)	\$32,417,327.04 \$29,556,366.79	\$32,739,125.28 \$29,849,765.01
BoKF - 2020C (San Marcos)  BoKF - 2020D (Buda)  BoKF - 2022A (CRWA)	\$12,483,362.29 \$5,230,126.41 \$0.00	\$38,037,236.52 \$5,282,044.48 \$14,578,067.71
BoKF - 2022B (Kyle)  BoKF - 2022C (San Marcos)	\$0.00 \$0.00 \$0.00	\$14,378,007.71 \$13,285,707.35 \$16,950,390.34
BoKF - 2022D (Buda)  Deposits to Escrow in Period	\$0.00 \$0.00 \$0.00	\$2,364,128.09
Accrued Interest  Percentage of Total Portfolio	\$355,046.43	\$748,722.46
Percentage of Total Portfolio  Total Investments & Cash Accounts	63.3%	56.7%

Benchmark Analysis			
Benchmark (US Treasury –	3.26%		
Daily Bill Rates: 4 weeks)			
TexSTAR Average Monthly	3.46%		
Rate			
Average Weighted Maturity	7.0 Days		

#### Schedule of TexSTAR Monthly Rate History October 1, 2018 – September 30, 2022

	Average Monthly Rate	Average Monthly Rate	Average Monthly Rate	Average Monthly Rate	Average Rate
	(FY 19-20)	(FY 20-21)	(FY 21-22)	(FY 22-23)	<u>Variance</u>
<u>Month</u>					
October	1.85%	0.12%	0.01%	2.85%	2.74%
November	1.62%	0.09%	0.01%	3.56%	3.46%
December	1.56%	0.01%	0.01%	3.97%	3.96%
January	1.55%	0.06%	0.01%		
February	1.56%	0.03%	0.01%		
March	0.96%	0.02%	0.11%		
April	0.44%	0.01%	0.32%		
May	0.24%	0.01%	0.65%		
June	0.20%	0.01%	0.99%		
July	0.20%	0.01%	1.40%		
August	0.16%	0.01%	1.95%		
September	0.13%	0.01%	2.29%		



#### **BOARD MEMBER PACKETS**

Wednesday, January 25, 2023 at 3:00 PM County Line SUD Offices, 8870 Camino Real, Kyle, TX 78640

**F.1** Report on Technical Committee activities. ~ *Graham Moore, P.E., Executive Director* 

#### **Background/Information**

The Technical Committee did not have a meeting in January

#### **Board Decision(s) Needed:**

• None.

### **BOARD MEMBER PACKETS**

Wednesday, January 25, 2023 at 3:00 PM County Line SUD Offices, 8870 Camino Real, Kyle, TX 78640

**F.2** Update on status of groundwater management in project target area, and Gonzales County Underground Water Conservation District, Plum Creek Conservation District, Groundwater Management Area 13, Region L Planning Group, Guadalupe-Blanco River Authority, Hays County and Capital Area Planning Group activities.

### Gonzales County Underground Water Conservation District (GCUWCD)

The GCUWCD met on January 10<sup>th</sup> – the Board discussed the Mitigation Program. On January 13<sup>th</sup> the GCUWCD held a workshop with the exporters to discuss the mitigation program. More information is presented later in this agenda on this topic.

### Plum Creek Conservation District (PCCD)

The PCCD held a meeting on January 17<sup>th</sup>. The Executive Director made a presentation to the PCCD updating them on the construction of the various projects.

### Groundwater Management Area 13

No update.

### Region L Planning Group

The next Region L meeting is scheduled for February 2nd.

<u>Guadalupe-Blanco River Authority; Hays County Activities; CAPCOG Activities</u> No update.

### **Board Decision(s) Needed:**

None.

### **BOARD MEMBER PACKETS**

Wednesday, January 25, 2023 at 3:00 PM County Line SUD Offices, 8870 Camino Real, Kyle, TX 78640

**G.** EXECUTIVE DIRECTOR AND LEGAL COUNSEL REPORTS - Update on future meeting dates, locations, status of Authority procurements, Executive Director activities, other operational activities and the status of legal issues, where no action is required. ~ *Graham Moore, P.E., Executive Director / Mike Gershon, Lloyd Gosselink Rochelle & Townsend, P.C.* 

### **EXECUTIVE DIRECTOR**

- February meeting will be in person on Wednesday, February 22<sup>nd</sup> and will be held at the Pauline Espinosa Community Hall in San Marcos.
- CD&P, the Authority's public relations group, has prepared a short survey to ensure that the issues the Board wants emphasized are being addressed. Mr. Moore will send out the short survey to the Board in early February.
- Mr. Moore will be out of the office on PTO from Monday, January 30<sup>th</sup> through Wednesday, February 1<sup>st</sup>.

### **BOARD MEMBER PACKETS**

Wednesday, January 25, 2023 at 3:00 PM County Line SUD Offices, 8870 Camino Real, Kyle, TX 78640

**H.1** Update and possible direction to Staff regarding construction of the Authority's Phase 1B program. ~ *Toby Flinn, P.E., Pape-Dawson Engineers* 

### Background/Information

Toby Flinn with Pape Dawson will update the Board on recent construction activities associated with the Phase 1B program.

### Attachment(s)

Phase 1B Construction Update – January 25, 2023 2022





Water Resources | Transportation | Land Development | Surveying | Environmental

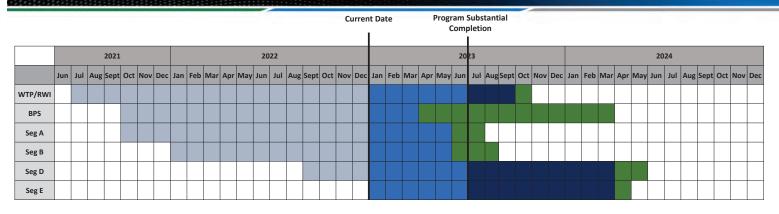
### **PROGRAM CONTRACT VALUES**

PAPE-DAWSON ENGINEERS

PROJECT	CURRENT CONTRACT VALUE	BILLED TO DATE	REMAINING	% COMPLETE
WTP/RWI	\$55,002,687.00	\$32,487,498.56	\$22,515,188.44	59.07%
BPS	\$19,726,758.71	\$12,173,301.91	\$7,553,456.80	61.71%
Seg A	\$49,471,384.71	\$36,460,978.55	\$13,010,406.16	73.70%
Seg B	\$41,962,809.16	\$21,553,604.20	\$20,409,204.96	51.36%
Seg D	\$46,663,969.35	\$0.00	\$46,663,969.35	0.00%

### **PROGRAM SCHEDULE DURATIONS**





Contract Dates					
Project	Notice to Proceed	Original Sub Completion	Current Sub Completion	Final Completion	Program Sub Completion Status (June 2023)
WTP/RWI	7/16/2021	7/16/2023	9/3/2023	11/2/2023	Behind 9 wks
BPS	10/25/2021	3/19/2023	3/19/2023	3/18/2024	On Time
Seg A	11/16/2021	6/9/2023	6/9/2023	10/7/2023	On Time
Seg B	2/15/2022	8/9/2023	8/9/2023	10/8/2023	On Time (Garney SCH showing SC 6/9/23)
Seg D	9/19/2022	4/1/2024	4/1/2024	5/31/2024	On Time

3

# Water Treatment Plant / Raw Water Infrastructure (Archer Western / Walker Partners)

PAPE-DAWSON ENGINEERS

### **Construction Status**

- Continued 48" Potable Waterline A installation
- Continued installation of the filter units process piping.
- · Continued masonry wall construction at Filter Complex.
- · Placed grade beams and SOG for the HSPS electrical building.
- Continued electrical ductbank and underground conduit installation.
- · Continued coating PMB structural steel.
- Began bypass vault construction and piping at HSPS
- Began 24" BWS piping installation at HSPS to Filter Complex
- · Completed the ARWA/GBRA connection
- Filled the Raw Water tanks to overflow level with water from GBRA well.
- Completed installation of the well site electrical canopy structural steel installation
- · Began installation od well site electrical panels
- · Began PMB steel erection at the Filter Complex



WTP - Filter Complex Sodium Hypochlorite Tank Setting

### WTP/RWI - PROGRESS PHOTOS



WTP – Filter Complex Setting Sodium Permanganate Tank



WTP – Filter Complex CMU Sodium Hypochlorite Room, North Wall



WTP – Filter Complex Installing Wall Girts 5

# Water Treatment Plant / Raw Water Infrastructure (Archer Western / Walker Partners)

#### PAPE-DAWSON ENGINEERS

### **Next Month - Projected Construction Activities**

- Connect to 36" GBRA GWI line and fill Raw Water Tanks
- Continue 48" PW-A installation.
- Continue installation of the filter units process piping.
- Continue electrical ductbank and underground conduit installation.
- Continue 24" Backwash Supply line installation.
- Continue bypass vault construction and piping at HSPS
- · Began installation od well site electrical panels
- Continue PMB structural steel erection at the Filter Complex.



WTP - 48" Potable Water Line Setting Pipe-57

# Booster Pump Station (MWH / Freese and Nichols)



### **Construction Status**

- Continue 42" DIP segment D installation
- Continue Segment B, C & D rework
- Continue electrical ductbank installation
- Formed SM#1 mechanical pad
- Rough-in conduits for the SM#1 mechanical pad
- · Erected concrete precast electrical building
- Set segment D steel discharge header.



BPS - Segment C Piper Rework STA 1+05

### **BPS-PROGRESS PHOTOS**





BPS – Segment B Pipe Rework Looking Towards 0+00



BPS – Segment B Pipe Rework



BPS – Ground Storage Tank Inspection

# Booster Pump Station (MWH / Freese and Nichols)



### **Next Month - Projected Construction Activities**

- Continued Segments B, C and D rework
- Continue construction of the SM#1 delivery point mechanical pad
- · Test pump suction header piping and backfill
- Continue segments B, C and D piping at the pump station



BPS – Outlet Pipe Anti-Vortex Inspection Inside Ground Storage Tank

# Segment A (Garney Construction / LAN)

PAPE-DAWSON ENGINEERS

#### **Construction Status**

Not Started ROW Cleared Pipe Delivered

Pipe Installed

Complete

Segme	nt A		
Activity	Status		
ROW Cleared	100%		
Pipe Delivered	100%		
Tunnels Completed	100%(15 of 15)		
Pipe Installed	48%		
Major Crossing (Plum Creek)	Start installation of launch shaft on West side of Plum Creek		

### **SEGMENT A - PROGRESS PHOTOS**



Seg A – STA 671+00 - Casing Placement Preparation



Seg A – STA 671+00 - Casing Placement Preparation



Seg A – STA 671+00 - Casing Placement 11

# Segment A (Garney Construction / LAN)

#### PAPE-DAWSON ENGINEERS

### **Next Month - Projected Construction Activities**

- Continue conducting testing on embedment material, native backfill and weld inspections thru HVJ
- Pipe Installation
  - Continue stripping, trenching, and pipe installation operations with pipe laying crew 1, near third crossing of Sand hill Road headed West towards 3158.
  - Continue stripping, trenching, and pipe installation operations with pipe laying crew 2, finishing laying through Dry Creek and continuing West towards Plum Creek.
  - Continue stripping, trenching, and pipe installation operations with pipe laying crew 3, West of Plum Creek and heading West towards RC Lane.
  - All pipe laying crews are loading carrier pipe in tunnels, pouring CLSM at
    ends of tunnels, pouring 3000 psi concrete anchors as they lay past
    appurtenance locations, installing test stations for cathodic protection, and
    stacking out precast at appurtenance locations after concrete cures.



Seg A - STA 671+00 - Casing Set



### **Construction Status**

Not Started

ROW Cleared

Pipe Delivered

**Pipe Installed** 


Complete

Activity	Status
ROW Cleared	100%
Pipe Delivered	67%
Tunnels Completed B1	100% (21 of 21)
Tunnels Completed B2 (Added Scope of Work)	50% (2 of 4)
Pipe Installed	34%
Major Crossing (TX 130)	Continue installation of launch shaft and start installation of tunnel under SH-130.

13

### **SEGMENT B - PROGRESS PHOTOS**





Seg B – SH130 – BORECO Excavating Entry Pit



Seg B – SH130 – 4" Water Line Break at Entry Pit



Seg B – SH130 – BORECO Excavated 4" Water Line at Entry Pit

# Segment B (Garney Construction / K Friese)



### **Next Month - Projected Construction Activities**

- Continue survey and staking for pipe staging and material deliveries on B1.
- Continue installation of LOC/SWPPP fencing on B1.
- Continue compaction testing and welding inspection by HVJ on B2.
- Start and finish interior joint grouting on B2.
- Tunnels
  - Install SH 142 tunnel to bring total to 2 of 4 (50%) on CP002 scope of work added to Seg B contract.
- Major Crossings
  - · Receiving shaft finished.
  - · Continue and finish installation of launch shaft.
  - Start installation of tunnel under SH-130.
- Pipe Installation
  - Loading carrier pipe at Church St. tunnel location #2 on B2
  - Continue final open cut pipe installation on original scope of work to be completed on Seg B2 (approximately 450 LF) and tie into carrier pipe at Church St. tunnel location #2.
  - Hauling off excess spoils from project site and spreading topsoil
  - Setting precast structures for appurtenances behind laying operation
  - Mobilize to BPS to start laying CP002 scope of work contract to tie in the yard piping at the BPS at the start ofB2.
  - Start and finish interior joint grouting on Seg B2 and CP002 scope of work added to Seg B.



SH130 - BORECO Excavating Entry Pit

### Segment D (SJ Louis / Freese & Nichols)

PAPE-DAWSON ENGINEERS

#### **Construction Activities**

- · Conducted bi-weekly progress meetings.
- SJ Louis superintendent, Antonio Perea, is onsite meeting with landowners and coordinating with utility companies.
- Submittals and RFI are being submitted and reviewed within SharePoint.
- · Started surveying and clearing limits.
- Started SWPPP installation and clearing operations.
- Started installation of temporary access gates and construction entrances.
- Started installation of cattle fencing along the easements as necessary.
- Full site shut down starting 12/23/22 and ending 1/3/23 for the holidays.

#### **Next Month - Projected Activities**

- · Continue surveying easements and clearing limits.
- Continue SWPPP installation and clearing operations.
- Continue installation of temporary access gates and construction entrances.
- Start embedment deliveries for pipe installation operations.
- Prep easements for pipe deliveries.
- Continue meeting with landowners and coordination with utility companies.



### **SEGMENT D - PROGRESS PHOTOS**










Seg D – Equipment Mobilization



Seg D - Equipment Set Up

**17** 

### **PROGRAM OVERSIGHT RECAP** RFIs This Period ■ RFIs To Date Submittals This Period ■ Submittals To Date ■ Test Reports This Period ■ Test Reports To Date 254 207 71 49 0 WTP/RWI BPS SEG B SEG D SEG A



### **BOARD MEMBER PACKETS**

Wednesday, January 25, 2023 at 3:00 PM County Line SUD Offices, 8870 Camino Real, Kyle, TX 78640

**H.2** Update and discussion regarding the status of the Authority's Phase 1B program, and direction to staff and consultants. ~ *Ryan Sowa, P.E., Kimley-Horn & Associates* 

### Background/Information

RyanH2 Sowa with Kimley-Horn will update the Committee on their recent activities associated with the Phase 1B program.

### Attachment(s)

- Phase 1B Program Update January 25, 2023
- Kimley-Horn Monthly Summary of Activities for December 2022

### **Board Decision(s) Needed:**

None.



## **Ongoing Progress**

- Design Milestone Status
  - Design Submittals
    - Segment C 100% submittal under Program review
    - North Inline EST 60% submittal under Program review
  - TWDB Reviews
    - WTP
      - Change Order No. 1 and 2 Release of Funds Under Review



## **Ongoing Progress**

- South Inline EST Procurement Schedule
  - Dec. 14<sup>th</sup> Advertisement
  - Jan. 27<sup>th</sup> Proposals Received/Opened
  - February Anticipated Contract Award
  - March Notice to Proceed



## **Pipeline Easement Acquisition Status**

		STATUS						
Pipeline Segment	Number of Parcels	(A) Appraisal/Offer in Development	(B) Negotiation	(C) = (A+B) Appraisal / Negotiation	(D) Condemnation in Process	` ′	(F) Purchase Agreement Signed / Possession Obtained	Final Settlement Outstanding
А	39	0	0	0	0	0	39	5
В	47	0	0	0	0	0	47	16
D	60	0	0	0	0	0	60	16
С	75	4	9	13	9	22	53	41
E	38	0	4	4	3	7	31	22
Well Field	16	0	4	4	0	4	12	4

Total 275 33 242 104



		ORIGINAL (FEB. 2019)	REVISED	
	Construction Package	ARWA Total Projected Cost	ARWA Total Projected Cost	DIFFERENCE
Submittal (%)	Combined Program Infrastructure			
Const.	Water Treatment Plant	\$ 25,200,000	\$ 29,500,000	\$ 4,300,000
Const.	Booster Pump Station & GBRA Meter Stations	\$ 12,100,000	\$ 13,700,000	\$ 1,600,000
100	Inline EST (South)	\$ 3,600,000	\$ 4,800,000	\$ 1,200,000
Const.	Pipeline Segment A	\$ 27,200,000	\$ 28,600,000	\$ 1,400,000
Const.	Pipeline Segment B	\$ 27,100,000	\$ 33,800,000	\$ 6,700,000
Const.	Pipeline Segment D	\$ 36,300,000	\$ 44,200,000	\$ 7,900,000
Const.	Pipeline Segment E	\$ 9,500,000	\$ 14,000,000	\$ 4,500,000
	Subtotal	\$141,000,000	\$168,600,000	\$ 27,600,000
	ARWA-Only Infrastructure			
Closed	Well Drilling	\$ 3,800,000	\$ 3,300,000	(\$ 500,000)
Const.	Raw Water Infrastructure	\$ 7,000,000	\$ 10,600,000	\$ 3,600,000
Const.	ARWA Booster Pump Station & Delivery Points	\$ 7,700,000	\$ 4,800,000	(\$ 2,900,000)
30	Inline EST (North)	\$ 5,400,000	\$ 6,500,000	\$ 1,100,000
90	Pipeline Segment C	\$ 64,500,000	\$ 68,600,000	\$ 4,100,000
Const.	Pipeline Segment E (ARWA-Only)	\$ 6,700,000	\$ 12,800,000	\$ 6,100,000
No Design	Administration and Operations Building	\$ 4,300,000	\$ 4,200,000	(\$ 100,000)
	Subtotal	\$ 99,400,000	\$110,800,000	\$ 11,400,000
	Total	\$240,400,000	\$279,400,000	\$39,000,000
ANUARY 20	23 UPDATE		CHANGE FROM DECEMBER UPDATE	\$3,300,000





ALLIANCE REGIONAL WATER AUTHORITY ATTN: GRAHAM MOORE 1040 HIGHWAY 123 SAN MARCOS, TX 78666

Please send payments to: KIMLEY-HORN AND ASSOCIATES, INC. P.O. BOX 951640 DALLAS, TX 75395-1640

Federal Tax Id: 56-0885615

Invoice No: 068706605-1222 Invoice Date: Dec 31, 2022

Invoice Amount: \$ 193,993.57

Project No: Project Name: 068706605

ARWA PROGRAM YEAR 5

Project Manager: SOWA, RYAN

Work Order No. 6

Duration: March 2022 - Feb. 2023

Invoice Duration: Dec. 1, 2022 to Dec. 31, 2022

### COST PLUS MAX

KHA Ref # 068706605.3-23656262

Description	Contract Value	Amount Billed to Date	Previous Amount Billed	Current Amount Due
PROGRAM MANAGEMENT PLAN UPDATES	4,896.50	1,809.50	1,809.50	0.00
STAKEHOLDER COORDINATION	189,521.00	139,816.02	124,367.73	15,448.29
BUDGETING	79,175.00	51,685.56	51,135.56	550.00
SCHEDULE	38,828.00	38,744.75	36,858.25	1,886.50
REPORTING	44,890.00	40,655.01	33,780.01	6,875.00
DATA MANAGEMENT	100,835.00	71,223.59	64,551.22	6,672.37
ENVIRONMENTAL MANAGEMENT	62,796.00	46,103.75	38,843.75	7,260.00
LAND ACQUISITION MANAGEMENT	563,942.50	490,297.13	441,995.75	48,301.39
TWDB MANAGEMENT	64,355.00	59,312.00	55,057.75	4,254.25
DESIGN STANDARDS	33,994.40	12,877.50	12,877.50	0.00
ENGINEERING DESIGN MANAGEMENT	204,034.00	184,651.94	171,764.94	12,887.00
QUALITY ASSURANCE	8,140.00	1,295.00	925.00	370.00
ELECTRICAL POWER PLANNING	30,183.00	275.00	275.00	0.00
PERMIT COORDINATION/TRACKING	48,510.00	44,573.28	41,784.78	2,788.50
PROCUREMENT AND CONSTRUCTION PHASE SERVICES	245,483.00	207,258.88	172,317.98	34,940.90
PROJECT ADMINISTRATION	38,165.50	23,780.88	21,763.50	2,017.38
OTHER SERVICES	65,400.00	49,885.75	597.50	49,288.25
ENVIRONMENTAL CONSTRUCTION PHASE SERVICES	165,942.00	143,458.49	143,004.74	453.75
Subtotal	1,989,091.00	1,607,704.02	1,413,710.46	193,993.57
Total COST PLUS MAX				193,993.57

Total Invoice: \$ 193,993.57

If you have questions regarding this invoice, please call (703) 674-1300.



January 20, 2023

### **Project Monthly Summary**

#### **December 2022 Tasks Performed:**

- Task 1 Program Management Plan Updates
  - Updated the Document Control Data Management Section given ARWA's document retention feedback.
- Task 2 Stakeholder Coordination
  - o Prepared and presented the Easement Acquisition Cost update at the Board meeting.
  - Coordination and/or meetings with entities including: Caldwell County, Guadalupe County, Bluebonnet Electric Coop, TxDOT, TCEQ, and TWDB.
  - o Continued weekly task coordination with Alliance Water.
  - o Prepared and presented the Technical Committee Meeting Update.
  - Prepared and presented the Project Advisory Committee Meeting Update.
  - o Prepared and presented the Board Meeting Update.
  - o Prepared for and held Monthly Status Meeting with Alliance Water.

### Task 3 – Budgeting

- o Addressed ARWA's comments on the budget projection and submitted updated budget projection.
- Prepared and presented the monthly Budget Update for the Technical Committee and Board meetings.
- Continued updates to Budget Workbook to include monthly tracking of actual costs for ARWA review.

#### • Task 4 - Schedule

o Integrated each project schedule into overall Program schedule. Developed and distributed the monthly Program schedule summary.

### • Task 6 - Data Management

- Updated Easement Acquisition tracking information to determine the number of easements with final settlement outstanding.
- Continued to coordinate with ARWA and Construction Management & Inspection Team to integrate construction data collected on the GIS WebMap.
- o Ongoing maintenance of Microsoft SharePoint Online program.
- Continued updating of web-based GIS for easement acquisition process and alignment changes.

#### • Task 7 – Environmental Management

• Assisted the Program Environmental Consultant in submitting Segment C Cultural Report and PCN for USACE review.

- Assisted the Program Environmental Consultant with THC coordination related to the burial relocation proceedings.
- o Continued coordination with ARWA and the Program Environmental Consultant regarding the burial relocation proceedings.
- Continued coordination with Program Environmental Consultant concerning the comments from the United States Army Corps of Engineers.
- o Monthly progress meeting and ongoing coordination with Program Environmental Consultant.
- Continued coordination between Program Environmental Consultant and Design Engineers.

### Task 8 – Land Acquisition Management

- o Continued negotiations with remaining Segment C parcels.
- o Coordinated the appraisal process for Segments C and W parcels.
- o Coordinated with Program Survey Consultant, Program Environmental Consultant, and Land Acquisition legal team to address questions that arise as part of the field work coordination process.
- o Performed weekly QC of parcel files in SharePoint, provided comments to Land Acquisition legal team.
- Weekly coordination meeting with Legal Land Acquisition team to discuss status of easement acquisition proceedings and to provide Program clarification on any questions/requests that have come from landowners.
- o Reviewed Program Appraiser and Program Survey invoices.
- Continued field work coordination to notify landowners of upcoming field work by consultants.

### Task 9 - Texas Water Development Board Management

- Coordinated with TWDB staff to track the status of funding release requests under review.
- o Continued coordination with ARWA, GBRA, and TWDB Staff to track all EFRs, environmental reports, and bid documents currently under review.

### • Task 11 - Engineering Design Management

- o Pipelines:
  - Segment A
    - Continue coordination with Design Consultant for construction phase services.
  - Segment B
    - Continued coordination with Design Consultant for construction phase services.
  - Segment C
    - Continued coordination with Design Consultant for final design.
    - Continued coordination with Design Consultant regarding ongoing pipeline alignment considerations.



- Segment D
  - Continue coordination with Design Consultant for construction phase services.
- Segment E
  - Reviewed and provided feedback on the Segment E Proposals.
  - Coordinated with Design Consultant during project procurement and construction phase services.
- Raw Water Infrastructure:
  - Continued coordination with Design Consultant for construction phase services.
- o Water Treatment Plant:
  - Continued coordination with Design Consultant for construction phase services.
- Booster Pump Station:
  - Coordinated with Design Consultant for construction phase services.
- o Inline Elevated Storage Tanks:
  - Continued coordination with Design Consultant during the South Inline Elevated Storage Tank final design and project procurement services.
  - Continued coordination with Design Consultant for final design development for the North Inline Elevated Storage Tank.
- Other:
  - Monthly progress meetings with all Design Consultants (pipelines, water treatment plant, raw water infrastructure, wellfield, booster pump station).
  - Review invoices, schedules, and risk logs for consultants.
- Task 13 Electrical Power Planning
  - Continued coordination with GVEC regarding electric service to the WTP and wellfield.
- Task 14 Permit Coordination/Tracking
  - Continued Permit coordination with Pipeline Consultants.
  - Continued coordination with Caldwell, Guadalupe, and Hays County TxDOT offices concerning roadway crossings.
  - Continued coordination with Caldwell, Guadalupe, and Hays Counties regarding on going permit reviews.
  - o Continued General Coordination with GVEC, BBEC, and LCRA.
  - o On-going Permit Tracking Log Updates.
- Task 15 Procurement and Construction Phase Services
  - Coordinated with South Inline EST Design Consultant during the procurement phase.
  - Continued coordination with Segment E Design Consultant during the procurement phase.
  - On-going coordination with WTP, RWI, BPS, Segment A, Segment B, and Segment D Design Consultants during the construction phase.



- Continued coordination with the Construction Management & Inspection team.
- Task 18 Environmental Construction Services
  - Attended construction status meetings.

### January 2023 Projection:

- Task 1 Program Management Plan Updates
  - Finalize the updates to the Document Control Data Management Section given ARWA's document retention feedback.
- Task 2 Stakeholder Coordination
  - Coordination and/or meetings with entities including: Caldwell County, Guadalupe County, GVEC, Bluebonnet Electric Coop, TxDOT, TCEQ, and TWDB.
  - Continue weekly task coordination with Alliance Water.
  - Prepare and present the Technical Committee Meeting Update.
  - Prepare and present Project Advisory Committee Meeting Update.
  - o Prepare and present Board Meeting Update.
  - o Prepare for and hold Monthly Status Meeting with Alliance Water.
- Task 3 Budgeting
  - o Begin preparation for Overall Program Budget projection presentation.
  - Prepare and present the monthly Budget Update for the Technical Committee and Board meetings.
  - Continue updates to Budget Workbook to include monthly tracking of actual costs for ARWA review.
- Task 4 Schedule
  - o Integrate each project schedule into overall Program schedule. Develop and distribute schedule update and memorandum.
- Task 6 Data Management
  - Continued coordination with ARWA and Construction Management & Inspection Team to integrate construction data collected on the new GIS WebMap.
  - o Ongoing maintenance of Microsoft SharePoint Online program.
  - Continued updating of web-based GIS for easement acquisition process and alignment changes.
- Task 7 Environmental Management
  - Assist the Program Environmental Consultant in addressing Segment C agency comments on submitted reports.
  - Continue coordination with ARWA and the Program Environmental Consultant regarding the burial relocation proceedings.

- Continue coordination with Program Environmental Consultant concerning the comments from the United States Army Corps of Engineers.
- o Monthly progress meeting and ongoing coordination with Program Environmental Consultant.
- Continue coordination between Program Environmental Consultant and Design Engineers.
- o Review Program Environmental invoices, schedule, and risk log.

### Task 8 – Land Acquisition Management

- Coordinate negotiations with remaining Segment C parcels.
- o Coordinate the appraisal process for Segment C and W parcels.
- Coordinate with Program Survey Consultant and Design Consultants to address questions that arise as part of the field work coordination process.
- Perform weekly QC of parcel files in SharePoint, provide comments to Legal Land Acquisition team.
- Weekly coordination meeting with Legal Land Acquisition to discuss status
  of easement acquisition proceedings and to provide Program clarification on
  any questions/requests that have come from landowners.
- o Review Program Appraiser and Program Survey invoices.
- Continue field work coordination to notify landowners of upcoming field work by consultants.

### Task 9 - Texas Water Development Board Management

- Prepare the Segment D Construction Phase Release of Funds request and submit to TWDB for review.
- Continue coordination with ARWA, GBRA, and TWDB Staff to track all EFRs, environmental reports, and bid documents currently under review as well as preparation of funding release requests.

### • Task 10 - Design Standards

- Review Construction Standards given questions arising from construction activities and coordinate with the Program Design Consultants as needed.
- Task 11 Engineering Design Management
  - o Pipelines:
    - Segment A
      - Continue coordination with Design Consultant for construction phase services.
    - Segment B
      - Continue coordination with Design Consultant for construction phase services.
    - Segment C
      - Begin review of 100% Submittal prepared by the Design Consultant.
      - Continue coordination with Design Consultant for final design.



- Continue coordination with Design Consultant regarding ongoing field work and pipeline alignment considerations.
- Segment D
  - Continue coordination with Design Consultant for construction phase services.
- Segment E
  - Continue coordination with Design Consultant for construction phase services.
- Raw Water Infrastructure:
  - Continue coordination with Design Consultant for construction phase services.
- Water Treatment Plant:
  - Continue coordination with Design Consultant for construction phase services.
- Booster Pump Station:
  - Continue coordination with Design Consultant for construction phase services.
- o Inline Elevated Storage Tanks:
  - Continue to coordinate with Design Consultant during the South Inline Elevated Storage Tank project procurement services.
  - Begin review of 60% North Inline EST Submittal prepared by the Design Consultant
  - Continue coordination with Design Consultant for final design development for the North Inline Elevated Storage Tanks.
- o Other:
  - Monthly progress meetings with all Design Consultants (pipelines, water treatment plant, raw water infrastructure, wellfield).
  - Review invoices, schedules, and risk logs for consultants.
- Task 13 Electrical Power Planning
  - Continue coordination with GVEC regarding electric service to the WTP and wellfield.
- Task 14 Permit Coordination/Tracking
  - o Continue Permit coordination with Pipeline consultants
  - o Coordinate with Hays County concerning the Site Development Permit.
  - o General Coordination with TxDOT.
  - Coordinate with Caldwell, Guadalupe, and Hays County TxDOT offices concerning roadway crossings.
  - Continue General Coordination with GVEC, BBEC, and LCRA.
  - o On-going Permit Tracking Log Updates.
- Task 15 Procurement and Construction Phase Services
  - Continue coordination with Segment E Design Consultant during the construction phase.



- o Continue coordination with Inline Elevated Storage Tank Design Consultant during the South Inline Elevated Storage Tank procurement phase services.
- On-going coordination with WTP, RWI, BPS, Segment A, Segment B, and Segment D Design Consultants during the construction phase.
- On-going coordination with the Construction Management & Inspection team.

### • Task 16 - Other Services

- Prepare the updated City of San Marcos Watershed Protection Plan for the Booster Pump Station Plat.
- Task 18 Environmental Construction Services
  - Attend construction status meetings.

### Scope Elements Added/Removed:

- Continue evaluation and revised prepared WTP Expansion options given GBRA's request for additional capacity at the WTP in the future.
- Continue evaluation of impacts to Phase 1B infrastructure based on WTP Expansion options recommended.

### **Outstanding Issues/Concerns:**

None at this time.

### **HUB Participation:**

32.8 % allotted by Contract (based on contract total fee)

<u>33.0</u>% to date of Billing

Design Consultant Certifications: N/A

Sub Consultant	Sub Consultant Certifications	Task Description	Contract Value (\$)	Percent Complete to Date (%)	Amount Billed to Date (\$)	Amount Paid to Date (\$)
Foster CM Croup, Inc.	DBE; AABE; MBE; SBE	Budgeting, Schedule, and Data Management	\$117,890.00	93.2%	\$109,861.88	\$108,761.88
Grubb Engineering, Inc.	ESBE; SBE; WBE	Electrical Power Planning	\$25,850.00	0.0%	\$-	\$-
Spitzer and Associates, Inc.	SBE; WBE	Land Acquisition Management	\$489,180.00	85.8%	\$419,941.04	\$376,483.18
V&A Consulting Engineers, Inc.	SBE; HABE; MBE	Cathodic Protection Standards	\$18,999.00	0.0%	\$-	\$-
		Subtotal	\$651,919.00	81.3%	\$529,802.92	\$485,245.06

### **BOARD MEMBER PACKETS**

Wednesday, January 25, 2023 at 3:00 PM County Line SUD Offices, 8870 Camino Real, Kyle, TX 78640

H.3 Update, discussion and possible direction to Staff regarding the status of negotiations of the Carrizo Water System Operations and Maintenance Agreement with the Guadalupe-Blanco River Authority. ~ Graham Moore, P.E., Executive Director

### Background/Information

Staff is preparing a broad overview of the status of negotiations with GBRA on the Carrizo Water System Operations and Maintenance Agreement. The update will be provided prior to the meeting and will be discussed with the Board at the meeting.

### **Board Decision(s) Needed:**

Possible direction to Staff.

### **BOARD MEMBER PACKETS**

Wednesday, January 25, 2023 at 3:00 PM County Line SUD Offices, 8870 Camino Real, Kyle, TX 78640

H.4 Update, discussion and possible direction to Staff regarding the request by the Gonzales County Underground Water Conservation District to borrow funds from the Eastern Mitigation Fund. ~ Graham Moore, P.E., Executive Director

### Background/Information

As a condition of the Authority being granted its original groundwater permits from the Gonzales County Underground Water Conservation District (District), the Authority agreed to enter into the HCPUA and GCUWCD Participation Agreement in the Eastern Gonzales County Dedicated Mitigation Fund (Mitigation Agreement) whereby registered wells in the eastern side are mitigated by the District. The Authority paid an initial sum of \$309,000 (\$30 per acre-foot) into the fund. The agreement stipulates that the Authority will pay into the fund a surcharge of \$0.0175 per thousand gallons on water exported out of the District. GBRA entered into a similar agreement with the District as the only other export permittee on the eastern side.

The western side of the District has a similar arrangement with funds coming from CRWA, SAWS and SSLGC. Exportation on the western side has been ongoing for more than a decade and therefore there has been more mitigation effort on that side. As a result of the ongoing mitigation, the western fund is currently out of money. The western side exporters are not scheduled to pay back into the fund until the end of 2023.

The District sent a letter to Alliance Water and GBRA requesting the ability to borrow \$40,000 from each of the permittees to utilize in the western fund. The intent would then be to pay back the eastern fund once the western exporters pay their respective amounts owed.

All of the exporters held a workshop with the District to discuss the situation. The District report that the primary reasons for the shortage in the western fund is that 1) they had a cluster of wells that required mitigation all at once in October 2022 and 2) prices for drilling having continued to escalate, but the export surcharge fee has not changed in more than a decade. The District would like to amend the agreements in the near future to increase the negotiated fee and to clean up some of the language in the agreements – the initial drafts will likely be circulated in the spring time.

Staff is seeking direction from the Board as to whether to allow the requested \$40,000 to be borrowed from the eastern fund. If the Board is agreeable, then Staff would need to work with the District to draft an amendment to the agreement that would allow for the transfer and would stipulate a date certain by which the funds would be replenished. The Board could also consider delegating the responsibility for the agreement to the Executive Director and legal counsel – this would potentially speed up the approval of the agreement and would allow the funds to be transferred more quickly.

### **BOARD MEMBER PACKETS**

Wednesday, January 25, 2023 at 3:00 PM County Line SUD Offices, 8870 Camino Real, Kyle, TX 78640

### Attachment(s)

- GCUWCD Request to Temporarily Utilize funds from the Eastern Mitigation Fund to supplement the Western Mitigation Fund
- HCPUA and GCUWCD Participation Agreement in the Eastern Gonzales County Dedicated Mitigation Fund

### **Board Decision(s) Needed:**

Possible direction to Staff.

522 Saint Matthew P.O. Box 1919 Gonzales, Texas 78629 Phone 830. 672.1047

January 3, 2023

Graham Moore, P.E. Alliance Regional Water Authority Executive Director 603 E. Hopkins Street San Marcos, TX 78666

RE: Mitigation Program

Dear Mr. Moore,

The Gonzales County Underground Water Conservation District met in a public meeting on December 13, 2022 to discuss mitigation. The Western Mitigation Program is out of funding. A larger number of wells on the Western side of the District were mitigated in the FY 2022-2023 due to the drought. The Board of Directors has asked me to reach out to discuss the possibility of temporarily utilizing Eastern Mitigation Funding to supplement the Western Mitigation Funding.

The district would use funds from the Eastern Mitigation Program, not to exceed \$40,000.00 in a fiscal year, to supplement the Western Mitigation Program. When the funds for the Western Mitigation Program are replenished, the Eastern Mitigation Program will be paid back in full. This would only occur in the event of the Western side of the District needing funds for mitigation. There are no outstanding Western Mitigation claims at this time.

Thank you for your consideration with this matter.

Regards,

Laura Martin

General Manager

Gonzales County

Underground Water

Conservation District

### HAYS CALDWELL PUBLIC UTILITY AGENCY AND

### GONZALES COUNTY UNDERGROUND WATER CONSERVATION DISTRICT PARTICIPATION AGREEMENT IN THE EASTERN GONZALES COUNTY DEDICATED MITIGATION FUND

### The Parties:

### Recitals

- 1. HCPUA is a political subdivision of the State of Texas. HCPUA intends to own and operate facilities to capture, produce, store, transport and deliver water to its current and future customers.
- 2. GCUWCD has been charged by the Texas Legislature with conserving and protecting the groundwater in Gonzales County, Texas and portions of Caldwell County, Texas. To that end, and pursuant to its enabling legislation and Chapter 36, the GCUWCD has promulgated a District Management Plan and Rules governing the issuance of permits for drilling, production and transportation of groundwater underlying GCUWCD's boundaries.
- 3. GCUWCD has adopted Rules relating to a well owner's responsibility to mitigate adverse impacts upon other water well users. The Parties acknowledge and desire to contractually adopt principles contained in such Rules and do so by this Agreement.
- 4. In the course of certain permitting actions, including contested case hearings, certain applicants and permittees, including HCPUA, have agreed to assist the GCUWCD in creating a dedicated fund that would be used by the GCUWCD for the purpose of investigating and evaluating mitigation claims and implementing mitigation measures for qualifying wells in Eastern Gonzales County in lieu of a permittee's obligations to perform its own mitigation under the District's Rules (the "Eastern Gonzales County Dedicated

- 1 -

Mitigation Fund" or the "Fund"). A permittee's payment of the specified amount shall satisfy that permittee's obligations concerning mitigation for qualifying water wells pursuant to the Rules of the District.

NOW, THEREFORE, in consideration of the mutual covenants and agreements contained herein, the Parties agree as follows:

- 1. Each participating permittee's share of the Initial Fund Principal shall equal \$30.00 per acre foot of water authorized to be produced and transported by such permittee in accordance with permits issued by the District. Inasmuch as HCPUA has been issued permits to produce 10,300 acre feet per year of water, HCPUA's initial payment to the Fund shall be \$309,000.00.
- 2. Participating permittees shall make payment of their share of the Initial Fund Principal to the District for deposit by the District into the Eastern Gonzales County Dedicated Mitigation Fund within 180 days following permittee's receipt of a final and non-appealable permit authorizing production requested by the permittee's application.
- 3. In order to ensure the continued viability of the Fund, HCPUA shall pay the District a negotiated export fee surcharge. Such export fee surcharge shall commence January 15<sup>th</sup> on the first full calendar year following the creation of the Fund and continue thereafter as provided herein. HCPUA shall pay an export fee surcharge in the amount of \$0.0175 per one thousand (1,000) gallons of water exported during the previous calendar year. Provided, however, such negotiated export fee surcharge shall not be imposed or collected during the first three (3) years of this Agreement when the Fund balance remains at or above \$250,000 as of July 1st of the previous year. Where payment of the surcharge is required by this Agreement, HCPUA shall make a lump sum payment to the District on January 15<sup>th</sup> of the applicable year. After the three (3) year period referenced herein, such negotiated export fee surcharge shall not be imposed or collected in any year when the Fund was at or above \$400,000 on July 1<sup>st</sup> of the previous year. When the District has determined no more mitigation is required, the District shall consider termination of the Fund and return the Fund balance to HCPUA and other participating permittees on the basis of each permittee's share of the total pro-rata payments into the Fund.
- 4. Wells that qualify for mitigation by the Fund shall be limited to wells located in Eastern Gonzales County east of the middle of the San Marcos Arch that:
  - a. were drilled on or before November 13, 2012;
  - b. do not produce water for a public water supply; and
  - c. meet the criteria for mitigation under the District's Rules and Policies.

- 2 -

Provided, however, HCPUA consents to the District deciding that the following wells qualify for mitigation by the Fund should the District choose to do so even though such wells may not have been timely registered with the District and may not produce water from the Carrizo Aquifer:

- 1. <u>Siebert</u>. The three (3) wells located on the property owned by Bruce and Joan Siebert existing as of December 7, 2011, such property being 450 acres, more or less, consisting of 124.174 acres out of the Ned Weddington Survey, Abstract No. 421, in Caldwell County, Texas and 309.47 acres as described in a deed from Gus W. Walla and Barbara Walla to Bruce L. Siebert and Joan Siebert, dated December 4, 1998 and filed in volume 809, page 720 of the deed records of Gonzales County, these wells being further described as District Well Nos. H239, H268, and H240 and further described on *Exhibit 1*, which is attached hereto and incorporated herein by reference.
- 2. Rancho de Sueños, L.L.C./McCorvey/McCorvey Real Estate Holdings, Ltd. Seven (7) wells located on the property owned by Tony McCorvey and/or Rancho de Sueños, LLC and/or McCorvey Real Estate Holdings, Ltd. existing as of May 18, 2012, such property being 1,833.793 acres more or less situated in Caldwell County as described in the deeds recorded in the Official Records of Caldwell County at Volume 289, Page 882 (4/30/2001 844.596 acres); Volume 501, Page 316 Document No. 073539 (7/16/2007 482.098 acres); Vol. 501, Page 321, Document No. 073540 (7/16/2007 17.44 acres); Vol. 501, Page 316 Document No. 073539 (7/16/2007 62.519 acres); and Document No. 112376 (4/12/2011 approx. 430 acres), and further described on *Exhibit 2*, which is attached hereto and incorporated herein by reference.
- 3. <u>Boriack</u>. The three wells located on the property owned by Ted Boriack existing as of May 18, 2012, such property being generally described as a 301.35 acres, more or less consisting of 300.35 acres out of the Prospect McCoy 1/3 League Abstract No. 342, in Gonzales County, Texas and 1.35 acres out of the Frederick Kistler League Abstract No. 33, in Gonzales County, Texas and further described on *Exhibit 3*, which is attached hereto and incorporated herein by reference.
- 4. <u>LePori</u>. One (1) well located on the property owned by Wayne LePori existing as of January 12, 2012, such property being 116.569 acres more or less situated in Gonzales County as described in the instrument dated September 15, 2008, recorded at Volume 989, Page 537 in the Official Records of Gonzales County, Texas, said well being further described as District Well No. G087 and further described on <u>Exhibit 4</u>, which is attached hereto and incorporated herein by reference.

Wells located on land leased or owned in fee simple determinable by the permit holders contributing to the Fund shall qualify for mitigation from the Fund, but wells located on land leased or owned in fee simple determinable by permit holders who do not contribute to the Fund shall not qualify for mitigation from the Fund.

- 5. If the District uses the Fund to deepen an existing well drilled into or producing water from the Carrizo formation or to drill a new well into the Carrizo formation or to lower a pump further into the Carrizo formation then the well will be drilled or deepened or the pump lowered so that the well owner may produce water from the Carrizo formation even if a drawdown in the Carrizo exceeds 200 feet, where practicable.
- 6. Permittee recognizes and acknowledges that the District may utilize monies in the Fund for investigating, evaluating and/or implementing mitigation by either contractors or employees and that the Fund may be used to cover administrative expenses, contractor costs, and equipment costs associated with such contractors or employees. By January 31<sup>st</sup> of each year following the creation and initial funding of the Fund, the District shall provide all participating permittees an accounting of Fund revenues and expenses and a report summarizing the mitigation claims that were inspected, evaluated or mitigated. Noncompliance with the terms of the Fund agreement by HCPUA shall be deemed noncompliance with HCPUA's permits issued by the District.
- 7. The duration of this Agreement shall be from the Effective Date and for as long thereafter as HCPUA, its successors or assigns, conducts water production operations within the boundaries of the GCUWCD. For purposes hereof, the term "water production operations" means any activity related or incidental to obtaining or maintaining permits or authority necessary for HCPUA to drill, test, produce or transport groundwater from within the boundaries of the GCUWCD.
- 8. All notices given hereunder must be in writing. Any written notice must be given by sending the same by United States certified mail, return receipt requested, or by personal delivery. Either party may change its address by written notice to the other and either party may confirm notice by electronic means.

The address for GCUWCD for all purposes under this Agreement and for all notices herein shall be:

Greg Sengelmann, General Manager
Gonzales County Underground Water Conservation District
P.O. Box 1919
920 St. Joseph St., Rm. 129
Gonzales, TX 78629
TEL/FAX: 830/672-1047

TEL/FAX: 830/672-1047 EMAIL: gcuwcd@gvec.net

The address for HCPUA for all purposes under this Agreement and for all notices herein shall be:

Hays Caldwell Public Utility Agency c/o Lockwood, Andrews & Newnam, Inc. Attn: Graham Moore 400 W. Hopkins, Suite 203 San Marcos, TX 78666

TEL: 512/396.4040 x 5162 EMAIL: gmmoore@lan-inc.com

- 9. This Agreement is being executed, delivered, and is intended to be performed in the State of Texas. Texas law shall govern the validity, construction, enforcement, and interpretation of this Agreement, unless otherwise specified herein. Gonzales County, Texas shall be the sole venue for any action or proceeding related to this Agreement.
- 10. This Agreement shall be binding upon and inure to the benefit of GCUWCD and HCPUA and their respective successors and assigns and shall be construed without respect to which entity was the drafter of this Agreement.

(The remainder of this page is intentionally left blank. Signature pages follow.)

POSTED on October  November 13, 2012, pursuant t  Underground Water Conservation District.	31, 2012 ar o Agenda Item	nd APPROVED on _ by Gonzales County
	GONZALES CO UNDERGROUN CONSERVATION	D WATER
	Printed Name	Bruce Patteson
	Title:	Board President
	Date: 12-17-12	2
ATTEST:		
By: Shell Printed Name: Steve Ehrig Secretary		

Date: /2-/7-/2

ATTEST:

By:

Printed Name: Chris Betz

Title: Board Secretary

Date: NOVEMBER 78, TOIZ

Month Registered: 5  GONZALES COUNTY REGISTERED WELLS  Year Registered 2011  Well Registration Number: H239 H 239  Owner: Bruce & Joan Siebert Phone: 830.540.3838  State Wall ID/Grid #: County Property ID Address: 1143 Buck Branch Rd Waelder TX 78959  Well Report Tracking #: Well to cation  Survey Name: Samuel Hayslett: Abstract: 11  Remarks:											
5/18/2011 Greg visited - Wt. 57', elev. 46											
Use of Well: Domestic Siebeit's personal Arril 2011 GBRA water analysis											
Name of Driller: Richter Drilling Date Drilled February 2000 attached to record. Pump set at 160'.											
Total Depth (ft) Water Bearing Formation Queen City Aquifer   Determination											
Casing Size (in Horsepower of Pump GPM GPM											
Screen/Perf Depths:  District Use Only											
Latitude 29 45 19.2 Longitude 97 23 37.8 Latitude 29.755333 Longitude: -97.393833 Longitude: -97.393833 Longitude: (Degree) (Minute) (Second) (Decimal Degree) (Decimal Degree)	コ										
Field Inspection: 5/18/2011											
Static Water Level (ft) 64 Date February 2000 Is this well Flowing" Static Pressure (psi):											
TDS (ppm) Date Tested	•										
Temp (C) Salinity (ppt) Conductivity (mohms) pH Iron (PPM)  Name of person inspecting this well: Greg Sengelmann. Date 5/31/2011											
Name of person inspecting this well: Greg Sengelmann. Date 5/31/2011											
<del></del>											
Page											
d a second secon											
† g											
us .											

HCPUA MITIGATION AGREEMENT	Month Registered: 8 GONZALES COUNTY REGISTERED WELLS  Year Registered 2011 Well Registration Number: H268 H Z68											
ଦ୍ର	Owner: Bruce & Joan Slebert Phone: 830.540.3838 State Well ID/Crid #:											
Ä	(First) (Last) (Organization) 210.240.3572 County Property ID CC 29186											
ž	Address: 1143 Buck Branch Rd Waelder TX 78959 Well Report Tracking #:											
AG	(City) (State) (Zip)  This well is located on the property of: Slebert											
RE												
ĭ	Number of contiguous acres of water rights owned at well site 455											
Ä	Well location CR 151, aprox 1.090 miles from Hwy 304											
٦.	Survey Name: Weddington Abstract: 421											
	August 2011 Greg visited: MP 1.5', WL 40.70'											
SIE	The state of the s											
₽EI	Amilia											
곡	Total Depth (ft) Water Bearing Formation Queen City Determination											
SIEBERT WELLS	Casing Size (in Horsepower of Pump GPM GPM											
S	Screen/Perf Depths:											
	District Control of the Control of t											
	Latitude 29 45 12.6 Longitude 97 23 51.6 Latitude 29.753500 Longitude: -97.397667 Location Method (Degree) (Minute) (Second) (Degree) (Minute) (Second) (Decimal Degree) (Decimal Degree)											
	Field Inspection: 08/2011											
	Static Water Level (ft) 40.70 Date 8/2011 Is this well Flowing? Static Pressure (psi:											
ш	TDS (ppm) Date Tested											
EXHIBIT 1, Page	Temp (C) Salinity (ppt) Conductivity (mohms) pH Iron (PPM)											
B	Name of person inspecting this well: Greg Sengelmann Date 8/19/2011											
<u>,                                    </u>												
Pa												
2 of												
ſω	•											

HCPUA F	Month Registered	: 5 2011	Well Regi	GONZALES stration Number: [	COUNTY H240	REG	STERED 1	WELLS			
MITIGATION 8	Owner: Bruce &	Joan Si	ebert			<del></del>		Phone:	830.540.3838	State Well (D/Grkl #:	67-14-7
ĞA	(1	irst)	(Last)		(Organ	ization)		<b>.</b>	210.240.3572	County Property ID	
Ä	Address: 1143	Buck Branch I	₹d	Waelder		TX	78959	. (		Well Report Tracking (A:	
δŽ				(City)		(State)	(Zip)			1	
86	This well is locate	d on the proper	rty of: Slebert	/ Back Pasture	Well					J	
双型	Number of contig	uous acres of w	ater rights owner	i at well site	455						
830 540 3848 N AGREEMENT	Well location					· · · · · · · · · · · · · · · · · · ·					
Z	Survey Name: F S	Shannon	A	ostract: 508		***************************************			Remarks:		
	-	estock							5/18/2011 461'	Greg visited, WL 56.	75', MP 2.0', clev
SIE	Name of Driller:	Lone Star Dr	illina	Date Drill	ed 10/20	/2006			701		
SIEBERT	Total Depth (ft)			ion Queen City		7 /4	miles				
WELLS	Casing Size (in [	4" pvc Horse	spower of Pump	GPM [							
ST	Screen/Perf Depth	ıs:		. 14 4		ereser we e		r r. Par	L		•
	Latitude 29 (Degree	44 54, (Minute) (Seco		District Use Only  97 23 (Degree) (Minute			29.74836 (Decimal Degr		tude: -97,38400 (Decimal Degre		
	Field Inspection:	5/18/2011									
	Static Water Leve	el (ft) 57	Date 10/20/2	006 ls this	well Flow	ing?[		Static Press	sure (psix		
ata	TDS (ppm)	Date 1	l'ested								
erra Natal IBIHXE	Temp (C)	Salinity (pp	ot) Co	nductivity (mohn	ıs)	pН	Ir	ron (PPM)			
Ē,⊒	Name of person is	aspecting this v	well: G	reg Sengelmanr	Date	е	5/31/2011				
, Pag											

LONE STAR DRILLING

McCorvey Well #1

Send original copy by certified return receipt requested mail to: TNRCC, MC 177, P.O. Box 13087, Austin, TX 78711-3087

ATTENTION OWNER: Confidentiality Privilege Notice on an reverse side of Well Owner's copy (pink)	-	of Texas REPORT			Toxas Water Well Drillers Advisory Council MC 177 P.O. Box 13087 Austin, TX 78711-3087 512-239-0530		
	OFUEL WILL ADDR	ess /	10 B	lickory shadow	Houston	TX. 7	7055
2) ADDRESS OF WELL:	me) /		w,	Ochi TX. 784	(City)	(State)	(ZID)
County Calawoll	(Street, RFD or other)		(City)	(State) (Zip)	34 GRID #	<i>6717</i>	<del>-1</del>
3) TYPE OF WORK (Check):	· · · · · · · · · · · · · · · · · · ·	Monk	_	2 101	Domestic	5)	- War
MewWell □ Deepening □ Reconditioning □ Plugging	industrial infigation in	-	_		Tostwell	THE	
8) WELLLOG:	DIAMETER OF HOLE	7)	DRILLI	NG METHOD (Check): [1 Or	von	]	13
Started 21211 7502	Dia. (in.) From (it.) To (it.)  81/2 Surface 240		☐ Airi	Rotary [[]rMudRotary [ˈ] So Hammer [ˈ] Cable Tool [ˈ] Je			
Complete 10 122 502			☐ Oth				Ŋ
From (ft.) To (ft.) Descript	ion and color of formation material	8)	Boreho		pen Hole	] Straight Wal	
0 - 3 50 3 - 5 RA	à. Class		-	erreismad 🛮 🗗 Gravel Packed I Packed give Interval from 🧘	[] Other	1. to _,2 40	ħ,
5 - 10 Gr	ey Clay	CAS	SING, BI	ANK PIPE, AND WELL SCREEN	DATA:		************
10-20 Ra	SAQ, WAISAQ MIX	Dla.	New	Steel, Plastic, etc. Perl., Slotted, etc.	Se	iting (ft.)	Gage Casting
44-65 500	W Iron Car Gravel	(in.)	Used	Screen Mfg., if commercial	From		Screen
65- 106 500 106- 132 Sna		5	IV.	PLASSIC DCLAIN	nd 180	1270	1020
132 - 142 51	ale or						
170 = 190 55	A. Large		<u></u>				L
180- 240 54	à Large	•	CEMEN Cement	TING DATA (Rule 338,44(1)) ed from 170 (L to 16)	2 n, No. of	sacks used	10
				O11. to(_C	ft. No. of		6_
			Method: Coment	7 X 1	e	· · · · · · · · · · · · · · · · · · ·	
(Use reverse side of Well Own	er's copy, if necessary)		Distance	to septic system field fines or othe			
13) TYPEPUMP:    Turbins   Jet   Submersib	ele ( Cylinder		Method	of verification of above distance	VONE	01200	ation.
Cher				CE COMPLETION			
Depth to pump bowls, cylinder, let, etc	1.80_n	Specified Surface Stab Installed (Rule 338.44(2)(A))      Specified Steel Steeve Installed (Rule 338.44(3)(A))					
14) WELLTESTS:	,	i	D Pilles	s Adapter Usod (Rule 338,44(3))	b)]		
Type test: Pump Beller	☐ Jetted ☐ Estimated		☐ Appr	oved Alternátive Procedure Used (	Rule 338.71)		···
Yield: <u>30 gpm with 5</u>	. It. drawdown after hrs.	•	WATER	.111	ace Dat	21231	02
15) WATER QUALITY:			Static iev Ariesian	A	Dal	7.27	02
Did you knowingly penetrate any strate w constituenta?	hich contained undestrable	10)	PACKER	· ·	Туре	Depti	
···	DRT OF UNDESIRABLE WATER	12)	ACKE	NONE	1366	Depil	
Was a chemical analysis made?							
I hereby certify that this wall was drilled by me	/	and all o	I the etc	tements herein are true to the hos	of my knowles	das and heliat I	
understand that failure to complete items 1 thr	n 12 Mill tezinit iti tue toă(s) peluă termueă.	ior com	ipietion t	na resuminas.	- <i>(C</i> )2 i	UDJ	
COMPANY NAME LONE Star	or print)	erVy	VELL DF	ILLER'S LICENSE NO. 5	ו כאו	OPR	
APPRESS 245 C.R. 2	f0 Go:		2105	TX	(State)	786.	19
Monay letrestors		•	City) Signed)	None	(Sinte)	/with	<b>'</b>
	Wail Driller)		•		ed Driller Trair	19 <b>6</b> )	
Piea	so attach electric log, chemical analysis	, and c	ener pe	unoni information, il avallable.		4-4	

TNRCC-0199 (Rov. 05-21-98)

White - TNRCC

Yellow - DRILLER Pink - WELL OWNER

HCPUA MITIGATION AGREEMENT

McCORVEY WELLS

EXHIBIT 2, Page 1 of 6

05/19/2011 17:05 8305403484 LONE STAR DRILLING Send original copy by certified return receipt requested mail to: TNRCC, MC 177, P.O. Box 13087, Austin, TX 78711-3087

ATTENTION OWNER: Confidentiality  Philioge Notice on on reverse side  of Well Owner's copy (pink)  WELL F					Téxas W	P.O. 80 Austin, TX	ilers Adviso : 177 >x 13067 : 76711-3087	
1) OWNER TO BY McCor (Ne 2) ADDRESS OF WELL County Caldwell	ULY Well H2 W.  ADDR  FM 713 W  (Street, AFD or other)	ESS /	O H		<b>w /40</b> (cat (cat 21p)	**	TX, (Stale) 67-14	77055 t-4
2) TYPE OF WORK (Check):  Deepening Reconditioning Plugging  8) WELL LOG;	4) PROPOSED USE (Check):    Industrial   Infigation   In it Public Supply well, were plans as DIAMETER OF HOLE	ubmitted	[] Pu	,	g [] Tostv		5) ( 713	大
Date Drilling: 23 22 Completed 2 24 502	Dia, (in.) From (ft.) To (ft.)  SV2. Surface 2.30	8)	Alri	Rotary ( Mud Rotary Hammor	☐ Bored ☐ Jetted ☐ Open	Holo	Streight Wal	৸
From (ft.) To (ft.) Descript  O - 2 37  2 - 5 Ra  5 T	••		[] Und	iorreamed Gravol Pa il Packed give interval fro ANK PIPE, AND WELL SO	acked 13	Otherfi. t	<u>23</u> (	<u></u>
7 - 15 R8 $15 - 33$ Yel $33 - 64$ 500	Clay Clay Wh. Coarse V Grev Shale	Dia. (in.)	New pr Used	Steal, Plastic, etc. Peri., Slotted, etc. Screen Mig., if commer		Settin	180 180	Gage Casting Screen
135 - 230 Sol	Codrse		CENEN	TING DATA (Dula 298 A	1/11/1			
(Use reverse side of Well Ow	ner's copy, if necessary)	9) CEMENTING DATA_[Rule 338.44(1)] Camented from 10 ft. to 10 ft. No. of sacks used 05X  Methodused 7 ft. 0 ft. No. of sacks used 7 ft.  Methodused 7 ft. 0 ft. No. of sacks used 7 ft.  Distance to septic system field lines or other concentrated contamination 2 ft.						7 sx
13) TYPE PUMP:    Turbine   Jet   Submersil     Other     Depth to pump bowls, rylinder, jet, etc		Method of vertification of above distance NONE ON LUCCH!  10) SURFACE COMPLETION  [] Specified Surface Stab Installed [Rule 338.44(2)(A)]  [] Specified Steel Steeve Installed [Rule 338.44(3)(A)]						
14) WELL TESTS:  Type test: Pump Dealler  Yield: 15 gpm with 10	it Jetted Estimated tr. drawdown after hrs.	11) \	Appr	ss Adapter Used [Rule 33]  pved Alternative Procedure  LEVEL:  //el // ft. below i		338.71] Oate	2124	02
Did you knowingly penetrate any strata vonatituents?  Yes The lityes, submit "REPOType of water?  Was a chornical analysis made?	DEPT OF UNDESIRABLE WATER		Arteslan		_ gpm. T-	Date_	Depti	1
ADDRESS 845 C. R. Street of (Licensed)	TO 15 will result in the log(s) being roturned  - Drigt Pump Sorv  or print)  240 Gon2a  RFD)  Well Drillor)		PELL DI PELL DI Pity) Signed)	TX  NONE	547	ny knowledge 1 83   Siate)	WPK 7.862° (Z)F	7
Plea	ise attach electric log, chemical analysi	s, and c	ther pe	rtinent information, if ava	ilable.			<del></del>

TNRCC-0199 (Rev. 05-21-96)

White - TNRCC

Yellow - DRILLER

Pink · WELL OWNER

HCPUA MITIGATION AGREEMENT

McCORVEY WELLS

EXHIBIT 2, Page 2 of 6

Send original copy by certified return receipt requested mell to: TNRCC, MC 177, P.O. Box 13087, Austin, TX 78711-3087

ATTENTION OWNER: Confidentiality Privilege Notice on on reverse side at Well Owner's copy (pink)		of Texas REPORT			Texas Water Welt Drillers Advisory Council MC 177 P.O. Box 13087 Austin, TX 78711-3087 512-239-0530			
1) OWNER TORY Mc COLU- (Nan 2) ADDRESS PRIVELL: County Calla Well	ne)	المله	DH (City)	(Street or RFD)  (State)	18632 (26)	OUSTON Y) GRID# <u>F</u>	7X (State) 7-14	77055 -4
3) TYPE OF WORK (Check):  (K New Well Deepening Plugging  Reconditioning Plugging	4) PROPOSED USE (Check):  [Industrial   Irrigation   In it Public Supply wall, were plans supplementary of HOLE	bmitted	[] Pul	NRCC? TYes T	oring [] Testv ] No	· I	57 J	( )%
6) WELL LOG: Date Drilling: Started 2 2 5 502 Completed 26 402	Dia (in.) From (it.) To (it.)  Surface 2.50	7)	Air f	lammer [] Cable To	y ☐ Bored		113	Ŋ
From (ft.) To (ft.) Description  0 - 4 500  4 - 8 Ra.  9 - 23 Grey	Clay	8)	If Grave	ereamed (F Gravo il Packed give Interva) ANK PIPE, AND WELL	Packed 15	Other	Streight Wall	Ofr.
13 - 43 Ra. 43 - 60 Grey 60 - 65 Ima	Snay Clay Snay II Ogs	Dia. (in.)	New or Used	Steel, Plasfic, etc. Perf., Slottod, etc. Screen Mig., if com	nerolal	Settir From	To	Gage Casting Screen
	Shale Staks 1/2 Shale Staks 1/2 CK Grev	5	N	Plasarc, S	x reenad.	180	220	.020
50 - 160	dy shale På. Large, White halo	9) CEMENTING DATA [Rule 338.44(1)] Comented from 150 ft. to 140 ft. No. of sacks used 10 It. to 10 ft. No. of sacks used 6 Methodused 71.6m fc 9 p.e. Cemented by 10 let Distance to septic system field lines or other concentrated contamination 0, it.						
	/80_tt.	10)	SURFACE Special Specia	of varification of above do CE COMPLETION If jed Surface Slab Instal if jed Steel Steeve Install is Adapter Used [Rule oved Alternative Proced	lod [Rule 338, ed [Rule 338, 338,44(3)(b)]	.44(2)(A)] 44(3)(A)]		
Yield: 40 gpm with 5			WATER Static lev Artesian	rel	w land surface	Date .	2/26/0	02, 02
Yes No It yes, submit "REPO	RT OF UNDESIRABLE WATER* septh of strate50	12)	PACKER	WONE	Ţ	уре	Dopth	
I heraby certify that this well was drilled by me understand that failure to complete terms 1 thru COMPANY NAME	Dis will result in the log(s) being cetumod  Dis to Pump Serv  For printy  Gonza  FD) [	Le	ibietion i	tements herein are true and resubmitted. HILLER'S LICENSE NO.	. <u>54</u> ]	g3 W	862°	7
Piess	e attach electric log, chemical analysis	, and c	ther po	tinent information, if s	vallable.			

TNRCC-0199 (Rev. 05-21-96)

White - TNRCC

Yellow - DRILLER Pink - WELL OWNER

HCPUA MITIGATION AGREEMENT

McCORVEY WELLS

EXHIBIT 2, Page 3 of 6

05/19/2011 17:05 8305403484 LONE STAR DRILLING PAGE 05/[J/[] House Well Back Yourd McCorvey Well #4 Seed griginal coby, by certified feath receipt requested mall to: TNRCC, MC 177, P.O. Box 12087, Austin, TX 78711-3087 ATTENTION OWNER: Confidentially Texas Water Well Drillers Advisory Council State of Texas MC#77
P.O. Box 13087
Austin, 1X.78711-3087 Privilege Notice on on reverse side of Well Owner's copy (plink) **WELL REPORT** 1) OWNER ( ADDRESS 190 ADDRESS:OF V Hillar leManann, Dounty Lightig W1 GRID # 67 (City) TYPE OF WORK (Check): PROPOSED USE (Check): ☐ Monitor ☐ Environmental Soll Boring Domostic [] Now Well . . ☐ Despaning ☐ Industrial ☐ Imigation ☐ Injection ☐ Public Supply ☐ De-wetering ☐ Testwell ☐ Reconditioning. / ☐ Plugging If Public Supply well, were plane submitted to the TNRCC? [ ] Yes DIAMETER OF HOLE 6) WELLLOG: 7) DRILLING METHOD (Check): From (ft.) To (th) Date Drilling: Alf Rotary Mud Rotary Min Bored Started 91 Surfece ☐ Air.Hammer ☐ Cable Tool ☐ Jetted Completed Other\_ From (ft.) To (ft.) Description and color of formation material ☐ Straight Wall ☐ Underreamed Grave Packed: If Gravel Packed give interval ... from \_\_\_\_ CASING, BLANK PIPE, AND WELL SCHEEN DATA: Steel, Plastlo, etc. Perl., Blotted, etc. Setting (ft.) 563 Castina Used Screen Mig., If commercial (in.) From: Τo Screek SORI M 5mKs 9) GEMENTING DATA [Rule 336.44(1)]

Cemented from 335 (I. to 345 ft. No. of sacks used)

1. to 242 (I. No. of sacks used) remel Method used Comented by DELET (Use reverse side of Well Owner's copy, if necessary) Distance to septic system field lines or other concentrated contamination. 13) TYPE PUMP: Method of verification of above distance Non-☐ Jet enidnuT 🔝 (10) SURFACE COMPLETION : Ciher Specified Surface Slab Installed (Rule 338:44(2)(A)) Depth to pump bowle, cylinder, jet, etc. Specified Steel Sleeve Installed [Rule 338.44(3)(A)] ☐ Pitiess Adapter Used [Rule 338.44(3)(b)] 14) WELLTESTS: Approved Afternative Procedure Used [Rule 338.71] Type test: 5 Pump Ballor X Jetted
Yield: 25 gpm with 20 ft, drawdow ☐ Estimated 11) WATER LEVEL Static level 15) WATER QUALITY: Did you knowingly panetrate any strate which contained undestrable

Type of water? This is pertitioned analysis made? Pres 12 No

Thereby certify that this well was drilled by me (or under my supervision) and that each and all of the statements herein are true to the beat of my knowledge and belief. I understand that fallure to complete items 1 thru 15 will result in the log(s) being returned for completion and resultmitter.

COMPANY NAME

COMPANY NAME

Type or print)

Type or print)

(Signed) (Registered Driller Trainob).

(Liconsed Wall Driller) (Registered Driller Trainob).

Picase attach-electric log, chemical analysis, and other pertinent information, if available.

TNRCC-0199 (Rev. 05-21-95)

HCPUA MITIGATION AGREEMENT

TYES. A.NO

ADDRESS

If yes, submit "REPORT OF UNDESIRABLE WATER"

Yellow - DRILLER Pink - WELL OWNER
McCORVEY WELLS

12) PACKERS:

EXHIBIT 2, Page 4 of 6

Dooth

	e of Texas Water Well Drillers Advisory Council MC 177 P.O. Box 13087 Auetin, TX-78741-3087					
(Name)	512-239-0530  DRESS //995 FM 7/3 RAANKY TX, 78953 (Street or RFD) (City) (State) (Zip)					
County College Will 11995 FM 713 (Street, RFD or other)	Rosanky 7X. 78953 GRID # 67-13-Z.					
_	☐ Monitor. ☐ Environmental Soil Boring (Domestic 5)  Injection ☐ Public Supply ☐ De-watering ☐ Testwell submitted to the TNRCC? ☐ Yes ☐ No					
8) WELLLOG: Date Drilling: Started 8 19 1802  Completed 8 20 1802	7) DRILLING METHOD (Check): Drivon Dr					
From (ft.) To (ft.) Description and color of formation material  O - 2	8) Borehold Completion (Check): Open Hole Straight Wall Underreamed Gravel Packed Other If Gravel Packed give Interval from 300 ft. to 200 ft.					
37 - 47 Ra Snd, Fine 47 - 63 Sndy, Yel Clay W/Grave 63 - 104 Sndy Yel Shele	CASING, BLANK PIPE, AND WELL SCREEN DATA:  New Steel, Plastic, etc. Setting (ft.) Gage Did. or Perf., Stotted, etc. Ceating (in.) Used Screen Mig., if commercial From To Screen					
120-165 Shalow/ SAN SYRKS 165-190 SAN SAN SYONE, White	5 N Plastic, Screener 250 290 ,020					
190-210 Shale Grey white,	9) CEMENTING DATA [Rule 338.44(1)]					
(Uso reverse side of Well Owner's copy, if necessary)  13) TYPE PUMP:	Cemented from 200 ft. to 190 ft. No. of sacks used 85X  Office 100 ft. No. of sacks used 85X  Method used 7111114 0104  Cemented by 0101  Distance to septic system field lines or other concentrated contamination 0.ft.  Method of verification of above distance 1006 ft. 01 1000 ft.					
Turbine	10) SURFACE COMPLETION  Specified Surface Slab Installed [Rule 338.44(2)(A)]  Specified Steel Sicovo Installed [Rule 338.44(3)(A)]  Pitless Adapter Used [Rule 338.44(3)(b)]  [] Approved Alternative Procedure Used [Rule 338.71]					
Yleid: 40 gpm with 0 ft. drawdown after 4 hrs.  15) WATER QUALITY:	Static level 140 it. below land surface Date 2 20102  Artesian flow 0 gpm. Date 2 20102					
Did you knowingly penetrate any strate which contained undesinable constituents?  Yes IN No If yes, submit "REPORT OF UNDESIRABLE WATER"  Type of water? Fresh Depth of strate  Was a chemical analysis made? Type IN No	12) PACKERS! Type Depth					
I hereby certify that this well was diffied by me (or under my supervision) and that each and all of the statements herein are true to the best of my knowledge and belief. I understand that failure to complete from 1 thru 15 will result in the log(e) being returned for completion and resubmitted.  COMPANY NAME ON SHOULD HAVE PAMP SALV. WELL DRILLER'S LICENSE NO. 54183 LUPK  ADDRESS 845 C.R. 2 +0 GOADALS TX. 1862.9  (State) (State)						
	(Signed) (Registered Driller Traines)  ysis; and other pertinent information, if evaluable.					
	DRILLER Pink WELL OWNER VEY WELLS EXHIBIT 2, Page 5 of 6					

EXHIBIT 2, Page 5 of 6

McCorvey Well #6

ATTENTION OWNER: Confidentiality Privilege Notice on an reverse side of Well-Owner's copy (pink)	State of WELL R			Texas W	ater Well Drillers Advis MC 177 P.O. Box 13087 Austin, TX 78711-206 512-239-0520	
OWNER Richard Hasdor	H #3 AUDRESS	1199	5 FM 713	Posank	v TX	79953
ADDRESS OF WELL (Name) County: 444	995 FM 7/3 R	osank)	(Sirget or RFD)	8 <b>9</b> 53		(20)
TYPE OF WORK (Check): 4) PI	(Streat, RFD or other)	(City)	(State) Environmental Soil Bon	(Zip)		
Now Well: Deepsning	industrial impation in injective supply well, were plans submit	on 🗀 Pub	ilic Supply ☐ De wate	ing 🗓 Testv	refatte 5	1
			VG METHOD (Check):	□ Dıtven		
Date Drilling:		Alr A	ammer 🔲 Cable To		7/3	Port
		<u> </u>				1 N
om (ft.) To (ft.) Description and c	olor of formation material		le Completion (Check) Presmed Grave		Hole C Simiphi Wa	
	r Rock	ll Gravel	Packed give intervel	from 190	1. to _/3(	<u> </u>
10 - 43 Ra Sad 13 - 70 Sad 4/6	i Shale Lay Sixs	ASING, BL	ank pipe, and well	SCREEN DAT	A:	
	rev D	New la. or	Steel, Pleatic, etc. Parl., Slotted, etc.		Setting (ft.):	Gage
1 - 100 Shalu.	CONSTA	n) Used	Screen Mig. If comm		190 170	Screen
0-190 SAA. L	erge White		masne, s	Carried	7.10	102.0
	9	CEMEN	ING DATA IRuje 338	44611	<u> </u>	
		Cemente	id from 150 ft. 1	: <i>120</i> _6		
		Mathodu	sed Trail	100	No. of sacks used	25V
(Use reverse side of Well Owner's copy,	if nacessary)	Cemente	dby Polit			
TYPE PUMP:		Mothod o	to septic system tield in I verification of above di	es arother con	ncentrated soniaminatio	
Dittorie O Jet O Submersible O Corner Solar Mitr. 5 P	Cylinder		ECOMPLETION:			
Depth to pump bowls, cylinder, jet, etc., / 30	ft.	[] Speci	lied Surlaco Slab Install			•
WELLTESTS:			lied Steet Sleave Installe Adapter Used   [Pule:		44(3)(/\)}	
Typestest:   Pump   Baller   Jettec	☐ Eatimated		ved Alternative Procedu		338.71]	5
Yield: 20 gpm with 0 ft. drawdo	wn afterhrs. 11	) WATERL	116			
WATER QUALITY:		Static levi		viland surface gom.	Date 21391	01
Did you knowingly penetrate any strata which contaconstituents?						
Yes No Hyes, submit REPORT OF UN	IDESIRABLE WATER	) PACKER	s: //1////=	, 17	/pe Dept	n .
Type of water? Pepth of en Was a chemical analysis made? Yes	No LOCY			:		
				<del></del>		4
reby certify that this well was drilled by me (or under erstand that fallipre to complete items 1 thru 15 will ro	my supervision) and that each and a sult in the log(s) being returned for a	umpletjonal	ements herein ars trud : nd reaubmittal.	the best of m	ny knowladge end belief.	
UPANYNAME LONG Star DrLa	+ PumpSork		LLER'S LICENSE NO.	541	83 M L K	
priess 945 C.R. 240	Gon	2ales		TY:	7862	9
VStreet or RFP		(City)	NIMAGE	, (S	fate) (Z)	ple view
(Ucertaed Well Driller		(Signed)	11/0/11/	(Registered D	dller Trainea)	
	ilectric log, chemical analysis, an	d other port	inent information, if a	eldelle.		

#### EXHIBIT "A"

Field motes for a 301.70 acre tract or parcel of land being 300.35 acres situated in the Prospect McCoy 1/3 League Abstract No.342 Gonzales County, Texas and 1.35 acres situated in the Prederick Kistler League Abstract No.33 Gonzales County, Texas and being a resurvey of all those certain tract's being of Record in a Warranty Deed from Walton Crozier and Wife Annie M. Crozier, Robert Harrell Crozier and Wife Jackie Crozier, Beatrice Hutchens and Husband Beverly W. Hutchens and Leigh Crozier to Mary Crozier Brown being of Record in Volume 779 Pages 926-933 of the Gonzales County Official Records as follows:

First Trace

Called 75 acres herein after First Parent Tract.

First Parcel (Second Tract) called 150 acres herein after called First Parcel Parent Tract.

Second Parcel (Second Tract) called 75 acres herein after called Second Parcel Parent Tract.

Third Tract

Calculated at 0.51 acres herein after called Third Parent Tract and also includes 0.84 of an acre within the limits of an old Public Road (Closed adjacent to the West and South line's of said Third Parent Tract), said 301.70 acre tract is herein described by metes and bounds, (with bearing basis being GPS Grid North), as follows to-wit:

Beginning at a 5/8" fron rod set (All iron rods set are with plastic caps No. 4227), at Latitude 29°-43'-07.4870" and West Longitude 97°-19'-23.5046" for a common Record interior corner of Hattie Taylor called 122.481 acre tract being of Record in Volume 353 Page 189 of the Gonzales County Deed Records and Southeast corner of said Prospect McCoy 1/3 League said First Parcel Parent Tract from which a Twin 14" Diameter Live Oak Tree marked x this day bears South 46°-42'-09" West 120.24 feet and a found ½" iron pipe (not found of Record) at the base of a meandering fence corner bears North 10°-07'-16" West 52.41 feet.

Thence: For a common South line of said First Parcel Parent Tract as follows:

North 60°-01'-07" West with a Record North line of said 122.481 acre tract at 280.99 feet crosses a meandering fence line at 691.61 feet crosses a meandering fence line at a total distances of 1,114.16 feet a 60d spike set in the side of a 8" diameter leaning fence corner post in concrete at the common Westernmost corner of said 122.481 acre tract and Northeast corner of W.L. McArthur called 554.115 acre tract being of Record in Volume 370 Page 777 of the Gonzales County Deed Records for a angle point in this line herein described.

North 61°-33'-08" West at 1,605.23 feet a found 1 1/2" iron pipe for a common Northwest corner of said 554.115 acre tract and Northeast corner of the Veterans Land Board Tract called 11.333 acres being of Record in Volume 561 Page 783 of the Gonzales County Deed Records for a angle point in this line herein described.

North 60°-24'-27" West with the Record North lines of said Veterans Land Board Tract and Bruce P. Wilson called 11.333 acre tract being of Record in Volume 561 Page 799 of the Gonzales County Deed Records and Ponciano Botello Jr. called 11.333 acre tract being of Record in Volume 563 Page 861 of the Gonzales County Deed Records 1,884.92 feet a found 5/8" iron rod at the common Northwest corner of Botello Tract and Northeast corner of Paul L. Alexakis called 11.33 acre tract being of Record in Volume 561 Page 174 of the Gonzales County Deed Records for a angle point in this line herein described.

North 59°-56'-44" West along or near a existing fence 803.09 feet a 5/8" iron rod set for the Southwest corner of said First Parcel Parent Tract and this tract herein described.

Thence: Along or near a existing fence and common East line of Robert Otto Steubing called 117 acre tract being of Record in Volume 252 Page 406 of the Gonzales County Deed Records and West line of said First Parcel Parent Tract and Second Parcel Parent Tract North 29°-42'-39" East at 2,432.05 feet crosses a found Sucker Rod on line at a corner of Charles B. Roessler called 69.715 acre tract being of Record in Volume 541 Page 555 of the Gonzales County Deed Records and at a total distances of 2,448.40 feet a 5/8" iron rod set at the record interior corner of said 69.715 acre tract at the base of a fence corner post for a common occupied Northwest corner of said Second Parcel Parent Tract and this tract herein described.

HCPUA MITIGATION AGREEMENT BORIACK PROPERTY AND WELLS EXHIBIT 3, Page 1 of 3

#### **EXHIBIT** "A"

Thence: For a common North line of said Second Parcel Parent Tract and said First Parent tract as follows:

South 59°-35'-45" East at 587.98 feet a found 1/2" iron pipe at the base of a fence corner post for a common Southeast corner of said 69.715 acre tract and Southwest corner of Leanna M. Gosch called 73 acre tract being of Record in Volume 441 Page 24 of the Oil and Gas Lease Records for a angle point in this line herein described.

South 59°-59'-28" East with a common South line of said 73 acre tract at 1106.43 feet crosses a meandering fence and at a total distances of 2,211.21 feet a 5/8" iron rod set for a common Southeast corner of said 73 acre tract and Southwest corner of Leanna M. Gosch called 102 acre tract being of Record in Volume 403 Page 43 of the Gonzales County Deed Records for a angle point in this line herein described (said meandering fence 17' Right).

South 60°-31'-45" East at 318.32 feet crosses said meandering fence at 1,107.60 feet crosses a creek and at a total distances of 2576.28 feet a 5/8" iron rod set in a common West line of Farm

To Market Highway No. 1296 in a Old Public Road closed for a common Southeast corner of said 102 acre tract and Northeast corner of said Second Parcel Parent Tract and this tract herein described.

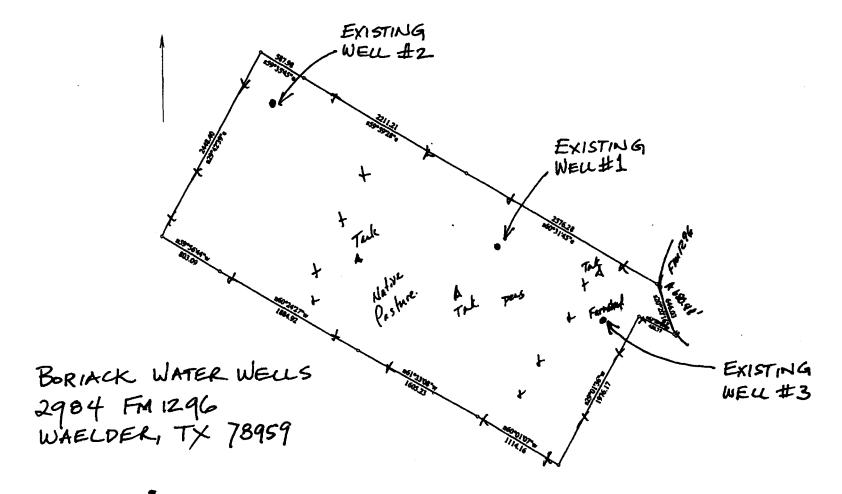
Thence: With a Nontangent curve to the left and common West Right of Way line of Farm To Market Highway No. 1296 being a part of Old Public Road Closed and part of State of Texas called 1.91 acre being of Record in Volume 260 Page 537 of the Gonzales County Deed Records Arc Length at 3.7 feet ± crosses the East line of said McCoy 1/3 League and West line of Kistler League and at a total distances of 680.41 feet a 5/8" iron rod set radius of said curve 613.10 feet and cord bears South 20°-20'-16" East 646.03 feet for the Easternmost corner of said Third Parent Tract and this tract herein described being in the North line of said 122.481 acre tract.

Thence: With Record lines of said 122.481 acre tract as follows:

North 51°-14'-34" West at 31.56 feet a 5/8" iron rod found at a angle point in a North line of said 122.481 acre tract and angle point in a South line of said Public Road (Closed) and this tract herein described.

North 63°-29'-00" West at 456.77 feet a 5/8" iron rod set at the Northernmost Northwest corner of said 122.481 acre tract and interior corner of this tract herein described from which a 18" diameter live oak tree found marked x bears North 77°-33'-01" West 73.31 feet and a 19" diameter live oak tree found marked x bears South 75°-46'-42" West 90.78 feet.

Thence: Continuing with a West line of said 122.481 acre tract and said Kistler League and East line of said McCoy 1/3 League South 29°-01'-36" West at 23.55 feet crosses a found 5/8" iron rod at the base of a fence corner post at 1,502.92 feet crosses a meandering fence line and at a total distances of 1,976.17 feet to the point of beginning as surveyed under the direct supervision of Stephen O. Pirkle Jr., Registered Professional Land Surveyor in the State of Texas, No. 4227, as shown on Texas Surveying Company Plat No. 2007-80 dated the 3<sup>rd</sup> day of January 2008.



Title:			Date: 06-11-2009
Scale: 1 inch = 800 feet	File: BoriackGonzales.des	RSL	
Tract 1: 302,750 Acres: 13187803	Sq Peet: Closure = s43,4757w 0.02 Feet: Precis	ion =1/957141: Perime	ter = 16342 Peet
001=n60.0107w 1114.16	006=a59,3545e 587.98	011 <b>=n63.2</b> 5	900w 456.77
002=n61.3308w 1605.23	007=a59.5928e 2211.21	012-29.01	36w 1976.17
003 <del>-16</del> 0.2427w 1884.92	008=s60.3145e 2576.28		
004=n59.5644w 803.09	009-a20,2016e 646.03		
005 <del>-1</del> 29,4239e 2448.40	010-n51,1434w 31,56		

HCPUA MITIGATION AGREEMENT	Month Registered: Well Regis	GONZALES (tration Number:	COUNTY REGISTERE G087 G 87	ED WELLS	Delete this Well	Add New Well	Main Screen	Exit Database
Ź	Owner: Wayne LePori			Phone: 97	9.268.1606	State Well ID/G	irid #:	
TIG	(First) (Last)		(Organization)	97	9.776.8779	County Prope	rty ID	
ATIO	Address: 4844 Afton Oaks	College Station (City)	TX 77845 (State) (Zip)	17.7		Well Report Track	ing #:	
Σ	This well is located on the property of: LePori /	Livestock Well						
RE	Number of contiguous acres of water rights owned	at well site: 11	7.57 ac					
E ME	Well location 847 CR 284, Harwood, TX 786	532						
7	Survey Name: T.S. Lee Ab	stract: 314			Remarks:			
	Use of Well: Livestock Domestic		i I		12/03/08 - W MP 0.6'			
	Name of Driller: Richter Well Drilling	Date Drilled	05/21/69		1969 Pump D	epth 160'		
LeP O	Total Depth (ft) 512 Water Bearing Formation Casing Size (in 4" steel Horsepower of Pump Screen/Perf Depths:	n Queen City	Aquifer Determination					
<u>∠</u>	Casing Size (in 4" steel Horsepower of Pump	3/4 GPM						
VEL L	Screen/Perf Depths:	The state of the s		e Armanian and Arman after produced advises (consistency process).	Professional to Calmana Sanaya a 1994. as 1 pr (1884-1974).			
		District Use Only				Well		
	Latitude 29 36 32 Longitude (Degree) (Minute) (Second) Field Inspection: 12/03/08	97 27 Degree) (Minute) (	45 Latitude 29.608 Second) (Decimal D		-97.462500 (Decimal Degree)	Location Metho	od:	
	Static Water Level (ft) 120.97 Date 12/03/08	Ic this v	vell Flowing?	Static Pressure	(mai):			
		15 till5 v	ven i lowing.	Static Pressure	(psi).			
п	TDS (ppm) 1406 Date Tested 12/03/06							
Ĭ	Temp (C) 24.6 Salinity (ppt) Con-	ductivity (mohms)	2.28 pH	Iron (PPM)				
BI 4,	Name of person inspecting this well:		Date					
Page 1 of 1								

#### **BOARD MEMBER PACKETS**

Wednesday, January 25, 2023 at 3:00 PM County Line SUD Offices, 8870 Camino Real, Kyle, TX 78640

**H.5** Discussion and possible direction to Staff regarding the Authority's standing committees. ~ *Graham Moore, P.E., Executive Director* 

#### Background/Information

Director Hjorth requested an item be added to a future agenda discussing the Authority's various committees. The Authority currently only has two committees, the Technical Committee and the Administrative Committee. The Technical Committee typically meets the second Wednesday of every month while the Administrative Committee meets as needed, typically 3-4 times during a year.

Attached is an excerpt from the Authority bylaws where committees are discussed, along with the Board adopted resolutions that created the Technical Committee and Administrative Committee.

#### Attachment(s)

- Excerpt from Bylaws regarding committees
- Resolutions creating the Technical Committee and Administrative Committee and making appointments to the committees

#### **Board Decision(s) Needed:**

Possible direction to Staff.

### Excerpt from ARWA Bylaws Adopted March 28, 2018

Section 3.7. <u>Technical Committee</u>. The Board may, by resolution, create a technical committee consisting of three or more Directors as voting members, and one or more persons who are not Directors as non-voting members. To the extent provided in the authorizing resolution, the committee may exercise powers delegated by the Board in the management of the Authority. Any such delegated powers shall not extend, however, to matters for which action of the Board is required by statute or in these Bylaws. The committee shall address the matters and act in the manner provided in the authorizing resolution. The committee shall keep minutes of its meetings and shall cause the minutes to be maintained in the office of the Authority, and shall report on its activities to the Board from time to time. The Authority shall give notice of any meeting of the committee in the manner required for a meeting of the Board under the Open Meetings Act and these Bylaws.

Section 3.8. <u>Advisory Committee</u>. The Board may, by resolution, establish an Advisory Committee composed of persons who are not Directors and who are, in the judgment of the Board, qualified to advise with respect to activities of the Authority. Members of the Advisory Committee shall serve for a term of one year or for a longer term fixed by the Board, not to exceed four years. Advisory Committee members shall be appointed by the Board, and may be removed by the Board at any time with or without cause. The number of members of the Advisory Committee and the topics to be addressed by the committee shall be fixed by the Board by resolution. The officers and Directors of the Authority may consult with the Advisory Committee from time to time with respect to the activities of the Authority, but the Advisory Committee shall in no way restrict the powers of the Board nor limit its responsibilities or obligations. The Advisory Committee shall have no responsibility for the management of the affairs of the Authority.

#### Section 3.9. Other Committees.

A. Standing Committees. The Board may, by resolution, create a standing committee to address one or more topics of an ongoing nature in the management of the Authority. The resolution shall specify the number of committee members, and it may include a delegation of authority to the committee in matters for which action of the Board is not required by statute or in these Bylaws. A committee shall consist of Directors as voting members, and it may include persons who are not Directors as non-voting members. Committee members shall be appointed by the Board, and may be removed by the Board at any time with or without cause. The committee shall address the topics and act in the manner provided in the resolution. The committee shall keep minutes of its meetings, which shall be maintained in the office of the Authority, and shall report on its activities to the Board from time to time. If the committee is authorized to take action on behalf of the Authority, the Authority shall give notice of the committee's meetings in accordance with the Open Meetings Act.

B. *Temporary Committees*. The Board may, by resolution or by motion and vote, designate three or more Directors, as voting members, and one or more persons who are not Directors as non-voting members, to constitute a temporary committee to address one or more topics. A temporary committee will function only in an advisory role to the Board. The Board may limit the duration of a temporary committee, and may remove or add members. A temporary committee will report on its activities to the Board, but it is not required to keep minutes of its meetings. Because of its purely advisory role, notice of a temporary committee's meetings under the Open Meetings Act is not required.



#### **RESOLUTION NO. 20180328-004**

A RESOLUTION OF THE ALLIANCE REGIONAL WATER AUTHORITY BOARD OF DIRECTORS CREATING A TECHNICAL COMMITTEE; MAKING APPOINTMENTS TO THE COMMITTEE; DELEGATING RESPONSIBILITIES TO THE COMMITTEE; PROVIDING FOR OTHER MATTERS RELATED TO THE COMMITTEE; AND DECLARING AN EFFECTIVE DATE

#### **RECITALS:**

- 1. Section 3.7 of the Bylaws of the Alliance Regional Water Authority (the "Authority") allows for the Authority Board of Directors (the "Authority Board") by resolution to create a Technical Committee consisting of three or more Directors as voting members and one or more persons who are not Directors as non-voting members.
- **2.** Section 3.7 of the Bylaws of the Authority allows for the resolution creating the Technical Committee to delegate powers related to management of the Authority to the Technical Committee, so long as the powers do not extend to matters for which action of the Authority Board is required by statute or in the Bylaws.
- **3.** The Authority Board, in Order No. 20170628-001, confirmed the conversion of the Hays Caldwell Public Utility Agency (the "Agency") to the Authority, continued in place all Agency policies, and continued in place the Executive Committee to which the Agency Board of Directors had delegated certain authority related to management of the Agency.
- **4.** The Authority Board wishes to create a Technical Committee as successor to the Executive Committee, continue in the Technical Committee the role and functions previously performed by the Executive Committee, provide for other matters to be addressed by the Technical Committee, and provide for the manner by which the Technical Committee will take action.

### BE IT RESOLVED BY THE BOARD OF DIRECTORS OF THE ALLIANCE REGIONAL WATER AUTHORITY:

- **SECTION 1.** The Authority Board creates a Technical Committee comprised of six Directors as voting members and one person who is not a Director as a non-voting member.
- **SECTION 2**. The Authority Board appoints James Earp, Travis Mitchell, Kenneth Williams, Tom Taggart, Steve Parker and Humberto Ramos as voting members of the Technical Committee, and a Councilmember to be appointed by the Buda City Council as a non-voting member of the Technical Committee.
- **SECTION 2.** The Technical Committee is authorized and directed to provide guidance, input and direction to the Authority's Staff and consultants as necessary on technical issues affecting the Authority's operations and capital projects.

Resolution 20180328-004 Page 2

SECTION 3. For all existing Authority policies and policies carried over from the Agency (including, without limitation, the Consultant Review Policy, Financial Policies, Investment Policy, Participant Request Policy, Property Acquisition Policy and Purchasing Policy), the Technical Committee will serve in the roles of the former Executive Committee and shall have the duties and authority previously indicated for the Executive Committee.

SECTION 4. The Technical Committee will be ongoing in nature and in general will meet on a monthly basis. Four or more voting members of the Technical Committee will constitute a quorum, and action by the Technical Committee will require the concurrence of a majority of a quorum of the voting members present at a meeting.

SECTION 5. The Technical Committee will keep minutes of its meetings and will cause the minutes to be maintained in the office of the Authority, and will report on its activities to the Authority Board from time to time. The Authority will give notice of any meeting of the Technical Committee in the manner required for a meeting of the Authority Board under the state Open Meetings Act and the Authority Bylaws.

SECTION 6. This Resolution shall be in full force and effect immediately upon its passage.

ADOPTED: March 28, 2018.

ATTEST:

Chair, Board of Directors

Secretary, Board of Directors



#### **RESOLUTION NO. 20181024-005**

A RESOLUTION OF THE ALLIANCE REGIONAL WATER AUTHORITY BOARD OF DIRECTORS CREATING AN ADMINISTRATIVE COMMITTEE; MAKING APPOINTMENTS TO THE COMMITTEE; DEFINING THE MATTERS TO BE ADDRESSED BY THE COMMITTEE; PROVIDING FOR OTHER MATTERS RELATED TO THE COMMITTEE; AND DECLARING AN EFFECTIVE DATE

#### RECITALS:

- 1. Section 3.9.A of the Bylaws of the Alliance Regional Water Authority (the "Authority") allows for the Authority Board of Directors (the "Authority Board") by resolution to create a standing committee consisting of three or more Directors as voting members and one or more persons who are not Directors as non-voting members, to address one or more topics of an ongoing nature in the management of the Authority.
- 2. The Authority Board wishes to create an Administrative Committee, provide for the matters to be addressed by the Committee, and provide for the manner by which the Committee will take action.

BE IT RESOLVED BY THE BOARD OF DIRECTORS OF THE ALLIANCE REGIONAL WATER AUTHORITY:

**SECTION 1.** The Authority Board creates an Administrative Committee comprised of three Directors as voting members and one person who is not a Director as a non-voting member.

SECTION 2. The Authority Board appoints AND HUCHSON, AME BACK, and MICE TAYLOT as voting members of the Administrative Committee, , and MICHACLO as a non-voting member of the Administrative Committee. Each of these initial appointees will continue as a member of the Committee until he or she is no longer a Director (voting members), or he or she is removed or replaced by the Authority Board.

SECTION 3. The Administrative Committee is authorized and directed to act in an advisory role to the Authority Board and staff and consultants on administrative matters affecting the Authority's operations. Initial matters to be addressed by the Committee include 1) assisting the staff in developing personnel policies for the Authority, and making a recommendation to the Authority Board on adoption of such policies, and 2) recommending to the Board the process by which annual compensation adjustments will be conducted for the Executive Director. Either the Authority Board or staff may request the Committee to address a matter. The Committee Chair may consult with the Board regarding a matter the staff has requested the Committee to address.

SECTION 4. The Administrative Committee will be ongoing in nature. At its initial meeting, the Committee shall elect a Chair from among its voting members for

Resolution 20181024-005 Page 2

a two-year term, and will set a regular schedule for its meetings. The Committee may meet on an alternate date at the discretion of the Chair, and the Committee is not required to meet if the Chair determines there is no business for the Committee to conduct. Two or more voting members of the Administrative Committee will constitute a quorum, and action by the Administrative Committee will require the concurrence of a majority of a quorum of the members present at a meeting.

**SECTION 5.** The Administrative Committee may request the assistance of outside resources, such as personnel from any of the Sponsors, if they deem the support necessary to complete the directed task.

SECTION 6. The Administrative Committee will keep minutes of its meetings and will cause the minutes to be maintained in the office of the Authority. The Committee will report on its activities to the Authority Board from time to time. Because of its purely advisory role, notice of the Committee's meetings under the Open Meetings Act is not required. However, the Authority staff will endeavor to provide notice of Committee meetings in accordance with the Open Meetings Act.

SECTION 7. This Resolution shall be in full force and effect immediately upon its passage.

ADOPTED: October 24, 2018.

ATTEST:

Chris Betz

Chair, Board of Directors

Secretary, Board of Directors

#### **BOARD MEMBER PACKETS**

Wednesday, January 25, 2023 at 3:00 PM County Line SUD Offices, 8870 Camino Real, Kyle, TX 78640

**H.6** Discussion and possible adoption of the Authority's Board of Directors meeting schedule for 2023. ~ *Graham Moore, P.E., Executive Director* 

#### Background/Information

The Board typically meets on the fourth Wednesday of every month, except toward the end of the year when the holidays interfere with this schedule. Below is the suggested meeting schedule for the remainder of 2023, taking into account the holiday schedule:

- Wednesday, February 22nd
- Wednesday, March 22nd
- Wednesday, April 26th
- Wednesday, May 24th
- Wednesday, June 28th
- Wednesday, July 26th
- Wednesday, August 23rd
- Wednesday, September 27th
- Wednesday, October 25th
- Wednesday, November 15th (3<sup>rd</sup> Wednesday of the month)
- Wednesday, December 20th (3<sup>rd</sup> Wednesday of the month)

#### **Board decision needed:**

Adoption of the Board meeting schedule for the remainder of 2023.

#### **BOARD MEMBER PACKETS**

Wednesday, January 25, 2023 at 3:00 PM County Line SUD Offices, 8870 Camino Real, Kyle, TX 78640

**H.7** Discussion of legislative issues for the 88<sup>th</sup> Texas Legislature, and possible direction to Staff. ~ Scott Miller / Jeff Hecker, The Schlueter Group

#### Background/Information

A new coalition called the Texas Water Infrastructure Coalition comprised of entities focused on securing funding from the legislature for water and wastewater projects recently formed. The group is non-partisan and has many of the leading industry water groups in Texas already signed on. The Executive Director added Alliance Water to the coalition – attached is the one-pager prepared by the group to discuss the reasons why water projects should be prioritized for funding.

#### **Bill Tracking**

On the following pages is a list of bills that have been filed that may be of interest to the Authority as of January 20, 2023. The Authority's initial position on the bill has been provided in the table based on the legislative priorities approved by the Board in December 2022. Most positions are marked as "Monitor", those that are marked as "Support" or "Opposed" are highlighted.

The list will continue to be updated and/or revised as new bills are filed and when they are assigned to committees.

The bill filing deadline for this session is March 10, 2023.

#### Attachment(s)

- Texas Water Infrastructure Coalition Pamphlet
- ARWA Bill Tracking as of 1/20/2023

#### **Technical Committee Decision(s) Needed:**

Possible direction to Staff.

















#### TEXAS SHOULD INVEST IN WATER INFRASTRUCTURE

Texas has an estimated \$32.7 billion surplus heading into its 2024-2025 biennium, presenting a generational opportunity to help Texas invest in water, wastewater, and flood/stormwater projects. A coalition of Texas water associations and key water stakeholders strongly encourages the State to invest in water infrastructure as outlined below. We also strongly support the Legislative Appropriations Requests and exceptional items for the Texas Water Development Board (TWDB), the Texas Commission on Environmental Quality, and the Public Utility Commission of Texas, which point to the critical need for investment in the Texas water workforce.

Why is investment in water infrastructure needed? Water infrastructure projects are critical for the health, safety, and economy of Texas.

- Texas' aging water infrastructure is in need of repair
- Booming population growth is increasing demand for water infrastructure and creating new needs that may exceed long-range planning estimates
- Increased frequency of extreme weather (drought, floods, freezes, etc) stresses water infrastructure and these events often expose a community's vulnerability
- Water infrastructure needs far exceed available funding capacity, and federal funds from the Bipartisan Infrastructure Law are insufficient to meet needs
- Greater financial and technical assistance outreach is needed, especially to small and rural communities
- Extreme water agency staffing shortages exacerbate process delays, adding significant costs to local projects. TWDB has the same number of staff to process financial applications as in 2013, before creation of SWIFT and the Flood Infrastructure Fund (FIF).

#### **Water Infrastructure Funding Needs**

Texas has large, unmet water and wastewater infrastructure needs. State and federal financial assistance continues to pale in comparison to the billions needed for water infrastructure. Additional grants and longer loan repayment terms could help communities more cost-effectively finance water infrastructure projects to the benefit of ratepayers. In a recent survey, aging infrastructure was identified as the largest driver of new capital projects, followed by population growth and regulatory compliance. Needs exist across small, mid-size, and large regional projects to support both basic system maintenance and asset

**Texas Water/Wastewater Infrastructure Needs** 

**Texas Water Infrastructure** 

Ratings 2021

Water Treatment

Source: American Society of

Wastewater Flood Mitigation

Civil Engineers

Levees

Dams

C-

D

C-

D

D+

**EPA Current Needs Survey** \$57B \$27B State Water Plan (10 years) State Water Plan (50 years) \$80B Apps. for SRF Funds (2023) \$5.3B despite \$750 million in 2023 SRF capacity with federal funds)

management, as well as new growth. Investment of state funds in water infrastructure - for both structural and nonstructural projects - is needed to ensure Texas communities can provide safe, clean water and keep up with growing demands into the future.

Flood and stormwater infrastructure funding is largely exhausted. TWDB received over \$2.4 billion in applications for the FIF, but the \$793 million appropriated for projects will be exhausted soon. The state's new regional flood planning process will cease after development of the state's first state flood plan in 2024 if the state does not provide additional funding. Adding funds for both the planning process and project implementation would address infrastructure deficiencies, reduce inequality, and reduce risks to the public, first responders, and private property.

**Texas Flood** Infrastructure Needs

**Draft Regional Flood Plans** \$37B FIF Capacity \$0 Future Flood Planning Funding

Investment in science and data is also needed to support water availability decisions and identify additional infrastructure needs. Up-to-date and accurate data in the form of Water Availability Models (WAMs), Groundwater Availability Models (GAMs), water loss reports, hydrologic and hydraulic models, and planning figures is important to inform how much water is available and what infrastructure projects are needed.

# TEXAS SHOULD INVEST IN WATER INFRASTRUCTURE Additional Coalition Partners

Texas Association of Clean Water Agencies
Texas Business Leadership Council
Texas Flood Management Association
Texas Ground Water Association
Texas Municipal League
Texas Society of Professional Engineers
Water Finance Exchange

Alliance Regional Water Authority Angelina Neches River Authority Anser Advisory Aqua Water Supply Corporation Brookshire-Katy Drainage District Delta Lake Irrigation District Franklin County Water District Freese and Nichols, Inc. Gulf Coast Authority Gulf Coast Water Authority Harlingen Irrigation District Invenergy Clean Water KIT Professionals, Inc. Lavaca Navidad River Authority Lower Colorado River Authority North Harris County Regional Water Authority North Texas Municipal Water District
Northeast Texas Municipal Water District
Nueces River Authority
Prairielands Groundwater Conservation District
Red River Authority
RSAH2O
Sabine River Authority
San Antonio River Authority
San Antonio Water System
San Jacinto River Authority
Tarrant Regional Water District
Texas Water Supply Partners
Upper Neches River Municipal Water Authority
Upper Trinity Regional Water District
Wells Branch Municipal Utility District

### ARWA Bill Tracking – 2023 / 88th Texas Legislature

ARWA – Bills to Monitor (as of 1/20/2023)										
Bill Number	Sponsor	General Information	Committee	ARWA Position						
HB 170	Spiller	Restrict public entities, including special purpose districts, from spending public money to pay a lobbyist		Oppose						
HB 495	Meza	<ul> <li>Requires a rest break of 10-minutes every 4 hours for construction workers; requires public entity to administer the requirement</li> </ul>		Monitor						
HB 537	Wu	Require governmental entity to post audit on website		Monitor						
HB 585	Raymond	Requires TCEQ to create a plan to protect water treatment facilities from electrical outages; catastrophic weather events; terrorist attacks; projected effects of climate change; other disruptions		Monitor						
HB 588 HB 1030	Raymond Shaheen	Creates a statewide disaster alert system through the Dept of Emergency Management		Monitor						
HB 622	Shaheen	Allows legal postings on website in lieu of newspaper publications		Support						
HB 712 SB 271	Shaheen Johnson	Require local governments to notify DIR about a security incident		Monitor						
HB 778 SB 283	Walle Echardt	Requires written verification from contractor and subcontractor on construction projects that Workers Comp is provided for all workers		Monitor						
HB 973	Zwiener	Adds grants to harden/weatherize water & wastewater systems from the Critical Infrastructure Res Fund		Support						
HB 1489	Tepper	Provides limitations on the CO issuances by local governments on public works projects.		Monitor						
HJR 26	Schofield	Amends Constitution to provide the right to repurchase real property acquired through eminent domain		Monitor						

### ARWA Bill Tracking – 2023 / 88th Texas Legislature

SB 40	Zaffirini	Requires TCEQ to develop and implement a boil water notice alert system	Monitor
SB 42	Zaffirini	Amends certain open meeting situations – imposes some additional requirements on virtual meetings	Monitor
SB 156	Perry	Amends Ch. 36 of Water Code to allow landowners to petition for rulemaking; clarify which DFC is to be used in a management plan; provide notice on certain applications.	Monitor
SB 175	Middleton	Prohibits political subdivisions form spending public funds on lobbyists or a lobbying association	Oppose
SB 223	Campbell	Requires a TCEQ public meeting on an application for an initial wastewater treatment permit in the county the facility would be located.	Monitor
SB 296	Perry	Requires TCEQ to updates is     WAMs for the Guadalupe, Lavaca,     Nueces, San Antonio, San Jacinto     and Trinity River basins	Support
SB 330 HB 1412	Hall Schaefer	Creates the Texas Grid Security     Commission, which includes a rep from water, to evaluate hazards and risks to the electric grid.	Monitor
SB 469	Springer	Redefines "rural politicial subdivision" for TWDB funding purposes to an a service area with a population of 10,000 or less – no part of which is located in an urban area, including a county with a population of 50,000	Oppose

#### **BOARD MEMBER PACKETS**

Wednesday, January 25, 2023 at 3:00 PM County Line SUD Offices, 8870 Camino Real, Kyle, TX 78640

I. BOARD MEMBER ITEMS OR FUTURE AGENDA ITEMS – Possible acknowledgement by Board Members of future area events and/or requests for item(s) to be placed on a future agenda where no action is required.

#### Background/Information

The Board Members have an opportunity to make announcements or to request that items be added to future Board or Committee agendas.

#### **BOARD MEMBER PACKETS**

Wednesday, January 25, 2023 at 3:00 PM County Line SUD Offices, 8870 Camino Real, Kyle, TX 78640

- **J.1** Executive Session pursuant to the Government Code, Section 551.071 (Consultation with Attorney) and/or Section 551.072 (Real Property Deliberations) regarding:
  - A. Water supply partnership options
  - B. Groundwater leases
  - C. Acquisition of real property for water supply project purposes

#### **BOARD MEMBER PACKETS**

Wednesday, January 25, 2023 at 3:00 PM County Line SUD Offices, 8870 Camino Real, Kyle, TX 78640

- **J.2** Action from Executive Session on the following matters:
  - A. Water supply partnership options
  - B. Groundwater leases
  - C. Acquisition of real property for water supply project purposes

### **BOARD MEMBER PACKETS**

Wednesday, January 25, 2023 at 3:00 PM County Line SUD Offices, 8870 Camino Real, Kyle, TX 78640

K. ADJOURNMENT